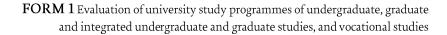


1. GENERAL INFORMATION OF THE STUDY PROGRAMME						
1.1. Name of the study programme	Graduate University St	Graduate University Study in Geography; course: Education				
1.2. Provider(s) of the study programme	Faculty of Science	Faculty of Science				
1.3. Type of study programme	Vocational study program	Vocational study programme University study programme X				
1.4. Level of study programme	Undergraduate	Graduate X	Integrated	Postgraduate specialist		
1.5. Manner of implementation of the study programme	Classical X	Mixed (Classical + online)	Online in entirety			
1.6. Academic/vocational title earned at	The bearer of this qualification is authorised to use the legally protected academic title of Master of Education in					
completion of study	Geography (Mag. Educ. Geogr.).					

2. INTRODUCTION	
	On the basis of official approval granted in 2005, the Dept. of Geography of the Faculty of Science of the University of Zagreb has been conducting a Graduate Research Study Programme in Geography since the 2008/2009 academic year. By way of the process of self-evaluation of teaching and on the basis of procedures stemming from the quality management system at the University of Zagreb (university student surveys, evaluation of study as a whole, questionnaires on study completion), the need has been identified for changes and augmentation of the study programme, particularly in the domain of attaining pedagogical-psychological-didactical-methodological competence, which has also been prompted by changes in the domain of attaining competence in the basic sciences. The changes have been made with the approval of the Faculty Council, the Quality Management Board and the Senate of the University of Zagreb.
2.1. Reasons for starting the study programme	Introduction of the Graduate Educator University Study programme stems from the needs of the Croatian education system. As compulsory subjects from the 5 <sup>th</sup> to the 8 <sup>th</sup> grades in primary school, a compulsory subject in the secondary school programme from the 1 <sup>st</sup> to the 4 <sup>th</sup> grade, and a mandatory subject in vocational schools, Geography occupies an important place in the education of pupils. Moreover, Geography belongs to the group of <i>national</i> subjects because its educative objectives promote the basic values referred to in the National General Curriculum: the dignity of human beings, freedom, justice, patriotism, social equality, solidarity, the dialogue of tolerance, labour, honesty, peace and health, conservation of Nature and the human environment and other democratic values. Geography opens up new possibilities for development of Croatian national, cultural, and spiritual identity within the complex globalisation process. In this period of the more emphasised integration of Europe, Geography points simultaneously to the importance of multi-culturalism, tolerance and to the European dimensions of Croatian society. Geography has particular importance in the promotion of the values to which the National General Curriculum pays particular attention, and those are knowledge, solidarity, accountability and identity. By the structure of the teaching programme, the objectives and outcomes of teaching and learning Geography contribute to the development of all eight basic competences (communication in the mother tongue, communication in foreign languages, mathematical



University of Zagreb

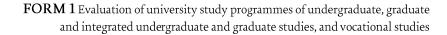


	competence in natural history and technology, digital competence, learning how to learn, social and civil competence, initiative and enterprise and, particularly, the development of cultural awareness and expression) and all inter-subject themes. The tradition of the representation of Geography in the school system reaches back to the very beginning of modern Croatian education. With the establishment of the Chair of Geography at the Faculty of Philosophy in Zagreb in 1883,
	the systematic training of Geography teachers began. The Dept. of Geography of the Faculty of Science, University of Zagreb, has been continuing that tradition right up until the present day.
2.2. Assessment of the study programme's usefulness relative to the demand in the labour market in the public and private sectors	According to the results of scientific research of human potential in the teaching of Geography in elementary and secondary schools in the Republic of Croatia, along with research into demographic development at the level of individual enrolment fields, the labour market in the public and the private sector have an annual need for some twenty to thirty Master of Education in Geography.
2.3. Compatibility of the study programme with the University mission and the strategy of the proposer, as well as with the strategy statement of the network of higher education institutions.	The proposed programme has been coordinated with the Development Strategy of the University of Zagreb (the ISKORAK 2001 initiative), the Research Strategy of the University of Zagreb 2008-2113, the Act on Higher Education of the University of Zagreb 2008-2013, the Bologna Declaration, the Strategic Development Plan of the Faculty of Science of 2008 and other documents connected with science and higher education. The proposed study programme has been coordinated with the Network of Higher Education Institutions and the study programme in the Republic of Croatia (the NVVO).
2.4. Comparability of the study programme with other accredited programmes in higher education institutions in the Republic of Croatia and EU countries (name two programmes at most, of which one is from an EU country, and compare it with the proposed programme (provide internet addresses of the programmes)	In structure and competences on completion of the proposed Study Programme, it is partly comparable with the following programmes: - the Graduate University Study in Geography (course education) – two subjects, University of Zadar, Dept of Geography, http://www.unizd.hr/Portals/6/DokumentiOdjela/Diplomski_dpd_14-15.pdf - One subject graduate university study of Applied Geography, University of Zadar, Dept of Geography, http://www.unizd.hr/Portals/6/DokumentiOdjela/Diplomski_jpd_14-15.pdf - the Second Level of the Master of Pedagogy Two-subject Study Programme in Geography, University of Ljubljana,
	Faculty of Philosophy, Dept. of Geography, http://geo.ff.uni-lj.si/sites/default/files/ge2_dvo-ped_2015-2016.pdf
2.5. Openness of the study programme to student mobility (horizontal, vertical in the Republic of Croatia, and international)	The proposed programme enables the mobility of students during study with the recommendation and supervision of coordinators and application of the ECTS grading scale. It should be emphasised that even up until now the Faculty of Science has stimulated and facilitated the mobility of students. In 1992, the Faculty of Science achieved <i>de facto</i> equalisation of the graduate level in the former undergraduate study with the Master's level (MSc) in study programmes at various European and non-European countries. On the basis of its own experience (1988), the Faculty of Science accepted the role in 1999 of a pilot-project institution for the university project introducing ECTS grades, and introduced the ECTS grading scale in all its



departments. The Faculty of Science was among the first faculties to introduce the Supplemental Diploma (1998) and Appendix according to ERASMUS.
In accordance with that, it has achieved mobility in its Geography programmes to date, primarily of non-Croatian
students and lecturers. In the entire Faculty of Science, the Dept. of Geography leads the way in the mobility of its
students going abroad and students coming from abroad. As part of the ERASMUS and CEEPUS projects, an
average of some ten students come to the Department, while some fifteen students from the Department of Geography leave for other universities at the same time.
We encourage the mobility of students and lecturers from higher education institutions, with which institutional co-
operation already exists:
<ul> <li>the Dept. of Geography, University of Zadar</li> </ul>
<ul> <li>the Dept. of Geography of the Faculty of Philosophy, University of Ljubljana</li> </ul>
<ul> <li>the Faculty of Philosophy, University of Maribor</li> </ul>
<ul> <li>the Faculty of Science and Educational Sciences, University of Mostar (Bosnia-Herzegovina)</li> </ul>
Eotvos Lorand University, Budapest (Hungary)
<ul> <li>the Institute of Karst Research, Postojna (Slovenia)</li> <li>the Technical University of Partmund, Feasibule f Particular (Correction)</li> </ul>
<ul> <li>the Technical University of Dortmund, Faculty of Regional and Spatial Planning (Germany)</li> </ul>
the Leibniz Institute of Geography, Leipzig (Germany)
the Institute of Geography of the Faculty of Science in Potsdam (Germany)
the University of Natural Resources, Vienna (Austria)
<ul> <li>the Institute of Geography and Spatial Planning, St Gallen University (Switzerland)</li> </ul>
<ul> <li>the Environmental Centre, Lancaster University (UK)</li> </ul>
<ul> <li>the Countryside and Community Research Unit, University of Gloucestershire (UK)</li> </ul>
<ul> <li>the Physical Geography Laboratory and the Environmental Centre, Blaise Pascal University and Limoges University (France)</li> </ul>
<ul> <li>the Institute of Geography, Bulgarian Academy of Science, Sofia (Bulgaria)</li> </ul>
The Dept. of Geography has also successfully implemented the mobility of its lecturers and associates with the aim of
research and continuous advanced learning, and the exchange of experience in the preparation of new projects. At least two university lecturers from abroad take part in teaching at the Dept. of Geography every year.
The vertical mobility of students is achieved through the openness of Graduate Study to students from other
departments of the Faculty of Science, other faculties within the University of Zagreb and from other universities in
acparations of the radius of obletice, other fadulates within the oriversity of Zagreb and form other universities in





	Croatia and from abroad. In relation to the number of students who continue their studies at the graduate level, and who have finished study at a preceding level at some other faculty, the Dept. of Geography is the leading department at the Faculty of Science. We expect a further increase in the vertical mobility of students with the newly proposed manner of enrolment in graduate study.
2.6. Relationship with the local community (economy, entrepreneurship, civil society, etc.)	Geography Teaching Practice is implemented at the Mladost Elementary School, the Fran Galović Elementary School, the Ljubljanica Elementary School, the Jabukovac Zagreb Elementary School, the Tin Ujević Elementary School, the 1 <sup>st</sup> Grammar School, the 4 <sup>th</sup> Grammar School and the 11 <sup>th</sup> Grammar School – all exercise schools. In that
2.7. Compatibility with requirements of professional organizations	way, the Graduate University Study of Geography in Education is linked with the economy and the local community. The proposed Graduate Study Programme is coordinated with the Statute of the Croatian Geographical Society – the umbrella professional organisation of geographers in Croatia.
2.8. Name possible partners outside the higher education system that expressed interest in the study programme	Elementary school and secondary school institutions outside the system of higher education for the Graduate University Study in Geography in Education have distinguished themselves. They are the Agency of Education, the National Centre for External Evaluation of Education, and the Agency for Vocational Education and Adult Education.
2.9. Other (as the proposer wishes to add)	

3. GENERAL INFORMATION	
3.1. Scientific/artistic area of the study programme	Interdisciplinary areas of science, the field of Geography
3.2. Duration of the study programme (is there an option of distance learning, part-time studying, etc.)	The study period lasts two years (4 semesters), there are no possibilities for distance learning and part-time study, although a demand exists on the labour market for part-time study.
3.3. The minimum number of ECTS required for completion of study	120 ECTS scale grades
3.4. Enrolment requirements and admission procedure	Candidates who have completed Undergraduate Study of Geography may apply for competitive enrolment in the Graduate University Study of Geography – Education. Candidates are rank-listed according to the average grade of all the examinations passed calculated up to the third decimal point.
3.5. Learning outcomes of the study programme (name 15-30 learning outcomes)	Professional knowledge, skills and abilities:         Knowledge and understanding of:         Principal theories and teaching methodology of geography         Fundamental methodology in education-related research.         Theory of pedagogy and didactics.         Sociology and psychology in education.         Elements needed for class preparation, conduction, evaluation and administration in school education.



	Locialities in the field of education
	Legislation in the field of education.
	Regional geography of Europe and the world.
	Cognitive abilities and skills:
	Applying knowledge in determining, defining and solving spatial problems of medium-level complexity.
	Ability to demonstrate the knowledge and understanding of essential facts, principles and theories in geography
	The ability to interpret and discuss actual geography-related problems and processes.
	The ability to transfer scientific information into education process, preparation and appropriate presentation of
	education materials.
	The ability to evaluate pupils achievements and grade them.
	Geography curriculum and teaching practice evaluation.
	The skills needed for evaluation, interpretation and synthesis of relevant information.
	Teaching skills in various teaching forms, methods, techniques and strategies.
	Practical abilities and skills:
	Modern technology assisted spatial orientation and other skills needed in fieldwork class.
	Skills related to the preparation, performance and evaluation of fieldwork class.
	Recognition and utilization of geographic information.
	Skills related to the usage of education materials and apparatus.
	Applying methodology in education-related research.
	Generic abilities and skills:
	Conducting literature research and use databases and other information sources.
	Information-technology skills: presentation programmes usage, word-processing and spreadsheet usage, data
	logging and storage, subject-related use of the Internet.
	Functioning effectively as an individual and as a team member.
	Autonomous continuous professional improvement needed in professional development.
	Skills related to the communication process in education.
	Class management.
3.6. Employment possibilities (list of potential	
employers) and opinion of three organizations	The Provider of the qualifications is trained for work in education in Geography in primary and secondary schools,
associated with the labour market on the	and in the general assignments in education in public service.
adequacy of anticipated learning outcomes	



(attach)	
3.7. Possibilities of continuing studies at a higher level	After completion of the Graduate Study of Geography – Education, students may enrol in the Postgraduate Doctoral Study of "The Geographical Foundations of Spatial Planning and Design" that represents a continuity of the Graduate Study established as far back as in 1960/1961, which has been expanded, augmented with new subjects and innovated since then. The Postgraduate Doctoral Study of "The Geographical Foundations of Spatial Planning and Design" lasts for three years, and the academic level attained on its completion is Doctor of Science (DSc). Students may also enrol in doctoral study at some other universities and in some other doctoral study programmes in Croatia and abroad.
3.8. If submitting proposals for graduate studies, name undergraduate studies of the proposer or other institutions that qualify for admission to the proposed graduate study	The undergraduate university study in Geography; course: research. Provider: Faculty of Science of the University of Zagreb. The undergraduate university study of Applied Geography; course: research. Provider the Dept. of Geography, University of Zadar.

4. DESCRIPTION OF THE STUDY PROGRAMME				
4.1. List of mandatory and elective courses and/or modules with class hours and ECTS credits (appendix: Table 1)				
4.2. Description of each course (appendix: Table 2)				
4.3. Structure of the study (number of semesters,	Number of semesters: 4			
trimesters, class size for lectures, seminars,	Size of lecture groups: 25 students			
exercises)	Size of groups for exercises/seminars: 25 students			
	In keeping with the Regulations on Study at the Faculty of Science and the Faculty of Philosophy of the University of Zagreb.			
4.4. Requirements for enrolment in successive semesters or trimesters	For enrolment in all subjects in the following year it is necessary to have passed all the examinations in the previous year. If the student has failed to pass all the prescribed subjects from a particular study year, he/she may enrol once again in the failed subjects in the following year and his/her ECTS scale grades shall be calculated as being encumbered [with an outstanding obligation], which means that he/she can enrol in subjects from subsequent years of study (under the condition that he/she has passed the foregoing prescribed subjects), up until fulfilment of the total encumbrance of 35 ECTS scale grades at the most. The preconditions (the preceding subjects) for enrolment in individual subjects (the subsequent subjects) shall be noted ahead of the appertaining tables that contain the Lecture Schedule. In order to enrol in the subsequent subject			
	according to the programme in the semester that immediately precedes it, it shall be necessary merely to attend lectures on the preceding subject, and to pass that subject prior to the subsequent one.			
4.5. List of courses and/or modules that the	Students of the Graduate Study of Geography – Education may choose electoral subjects from the list of Geographical			
student can take in other study programmes				



	Electoral Subjects in Integrated Undergraduate and Graduate Educator Study of Geography and History/History and Geography, subjects from Regional Geography and the geography of similar sciences from the list of Geographical Electoral Subjects in the Undergraduate Research Study of Geography (if they have not passed them during their undergraduate studies) as well as subjects from the list of pedagogical-psychological-methodological subjects in Integrated Undergraduate and Graduate Educator Study of Geography and History/History of Geography and Geography. Extra-curricular students may also enrol in other subjects at sectors of the University of Zagreb in agreement with the subject lecturer. Over the last three years, up to five students have been enrolling parallely in Geography; course: research (paying tuition fees in keeping with the decisions of the authorised Ministry and the University of Zagreb) and, under the same conditions, alumni who have completed study in one of the specialisations of Graduate University Study in Geography; course: research, have enrolled in the Graduate University Study in Geography; course: education as from the 2012/2013 academic year.
4.6. List of courses and/or modules offered in a foreign language as well (name which language)	No courses are offered in a foreign language.
4.7. Completion of study:	
a. Final requirement for completion of study	Final thesis       Diploma thesis       X       Final exam       Diploma exam       X
b. Requirements for final/diploma thesis or final/diploma/exam	All exams passed and all other obligations foreseen by the programme and a Diploma Thesis certified by the mentor/supervisor.
c. Procedure of evaluation of final/diploma exam and evaluation and defence of final/diploma thesis	The procedure commences with submission of the Graduate/Diploma Thesis theme of the student's own choice (on the appropriate form from the Student Office of the Dept. of Geography) as agreed with the lecturer – supervisor. The student shall be obliged to submit the Diploma Thesis theme to the Asst. Head Lecturer prior to the last sitting of the Dept. of Geography Council (the VGO) at the latest, in the semester prior to the one in which he/she shall be defending his/her Diploma Thesis. In agreement with the supervisor and in keeping with the general guidelines of the Dept. of Geography, the candidate shall commence work on the Diploma Thesis in an optimal scope of 50 pages. The main objective of the Diploma Thesis in the Graduate University Study of Geography shall be the application of the research approach in collecting, processing and interpreting information, by which the level of attained specialist competence of the student shall be demonstrated. On condition that the student has passed all the prescribed examinations and fulfilled all other mandated study obligations, at the approval of the student's Diploma Thesis biploma Thesis shall be deposited at the Student Office of the Dept. of Geography by 5 working days at the latest prior to the meeting of the VGO at which a three-member committee shall be elected to assess the defence of the Diploma



Thesis. The Diploma Thesis Committee may request additional changes and approve the compilation of a final version
of the thesis and set a date for its defence. The defence date shall be made public over at least one week. Prior to
such defence, the student shall be obliged to deposit at least one final copy with the Student Office of the Dept. of
Geography, and such version shall be in a hard copy and accompanied by a digital version, for the library archive.
Defence of the thesis shall consist of a brief presentation of the paper, lasting no longer than 20 minutes, and oral
responses to the question of the Committee's members, which shall relate to the paper, but could also encompass
mandatory material from the overall study programme. The defence procedure shall last for 60 minutes at the most.
The Committee shall separately assess the Diploma Thesis and the oral part of the examination and shall on that
basis (but not necessarily by taking an arithmetic mean of those two grades) issue its final assessment of the Diploma
Thesis. The supervisor shall enter the final grade in the student's Index/Graduation Book and in the ISVU [Information
System of Higher Education].



# Table 1. List of required and elective courses and/or modules with class hours and ECTS credits

LIST OF REQUIRED COURSES								
Year of study: 1 <sup>st</sup>								
Semester: 1 <sup>st</sup>								
MODULE	COURSE	COURSE TEACHER	L	S	Е	e- learning	ECTS	Required/ elective
	Teaching Methodology of Geography I	Z. Curić	4	0	0		7	Required
	Methodology of Teaching Pupils with Special Needs	N. Hrvatić	2	2	0		4	Required
	Fundamentals of Psychology of Education	T. Ljubin Golub	2	2	0		7	Required
	Elective 1	See Geography Elect. Subs. Table					3	Required
	Elective 2	See Geography Elect. Subs. Table					3	Required
	Elective 3	See Geography Elect. Subs. Table					3	Required
	Elective Pedagogical-Psychological- Methodological Subject 1	See PedPsyMet Elect. Subs. Table					3	Required

	LIST OF GEOGRAF	PHICAL ELECTIVE COURSES						
Year of study: 1 <sup>st</sup>								
Semester: 1 <sup>st</sup>								
MODULE	COURSE	COURSE TEACHER	L	S	Е	e- learning	ECTS	Required/ elective
	Geographic Aspect of Globalization	Z. Stiperski	2	1	0		3	Elective
	Geography of Southeast Europe	D. Pejnović	3	0	0		3	Elective
	Geography of East Asia	D. Njegač	2	1	0		3	Elective
	Geography of Anglo-America	L. Šakaja	2	1	0		3	Elective
	Geography of Latin America	S. Faivre	2	1	0		3	Elective
	Geography of Australia and Oceania	A. Filipčić	2	1	0		3	Elective
	Computer Use in Teaching Geography	D. Spevec, R. Vuk	1	0	2		3	Elective
	Climate and Tourism	A. Filipčić	2	1	0		3	Elective
	E school of Geography	S. Faivre	0	0	3		3	Elective
	Introduction to Astronomy	K. Pavlovski	2	1	0		3	Elective



	LIST OF REC	QUIRED COURSES						
Year of study: 1 <sup>st</sup>								
Semester: 2 <sup>nd</sup>								
MODULE	COURSE	COURSE TEACHER	L	S	Е	e- learning	ECTS	Required/ elective
	Teaching Methodology of Geography II	R. Vuk	1	3	0		7	Required
	Didactics	D. Tot	3	0	0		4	Required
	Communication in Education	D. Miljković	2	2	0		5	Required
	Elective 4	See Geography Elect. Subs. Table					3	Required
	Elective 5	See Geography Elect. Subs. Table					3	Required
	Elective 6	See Geography Elect. Subs. Table					3	Required
	Fieldwork in geography IV (60 hours/year)	According to decision of Geography Department Council					5	Required

	LIST OF GEOGRAP	HICAL ELECTIVE COURSES						
Year of study: 1 <sup>st</sup>								
Semester: 2 <sup>nd</sup>								
MODULE	COURSE	COURSE TEACHER	L	S	Е	e- learning	ECTS	Required/ elective
	Mineralogy and Petrology	D. Kurtanjek	2	1	0		3	Elective
	Regional Climatology	A. Filipčić	2	1	0		3	Elective
	Mediterranean	B. Fuerst-Bjeliš	2	1	0		3	Elective
	Urban systems of the world	D. Njegač	2	1	0		3	Elective
	Geography of Russia	L. Šakaja	2	1	0		3	Elective
	Geography of Asia	Z. Stiperski	2	1	0		3	Elective
	Introduction to Japanese Studies	Z. Stiperski	2	1	0		3	Elective
	Geography of Africa	R. Vuk	2	1	0		3	Elective
	Geography of Less Developed Countries	V. Prelogović	2	1	0		3	Elective



	LIST OF REC	QUIRED COURSES						
Year of study: 2 <sup>nd</sup>								
Semester: 3 <sup>rd</sup>								
MODULE	COURSE	COURSE TEACHER	L	S	Е	e- learning	ECTS	Required/ elective
	Geography Teaching Practice (90 hrs/p.a.)	R. Vuk					8	Required
	Methodology of Researching Education	S. Opić	2	0	0		4	Required
	Pedagogy	V. Bilić	2	1	0		4	Required
	Elective 7	See Geography Elect. Subs. Table					3	Required
	Elective 8	See Geography Elect. Subs. Table					3	Required
	Elective Pedagogical-Psychological- Methodological Subject 2	See PedPsyMet Elect. Subs. Table					3	Required
	Diploma Seminar		0	0	4		5	Required

	LIST OF GEOGRAF	PHICAL ELECTIVE COURSES						
Year of study: 2 <sup>nd</sup>								
Semester: 3 <sup>rd</sup>								
MODULE	COURSE	COURSE TEACHER	L	S	Е	e- learning	ECTS	Required/ elective
	Geographic Aspect of Globalization	Z. Stiperski	2	1	0		3	Elective
	Geography of Southeast Europe	D. Pejnović	3	0	0		3	Elective
	Geography of East Asia	D. Njegač	2	1	0		3	Elective
	Geography of Anglo-America	L. Šakaja	2	1	0		3	Elective
	Geography of Latin America	S. Faivre	2	1	0		3	Elective
	Geography of Australia and Oceania	A. Filipčić	2	1	0		3	Elective
	Computer Use in Teaching Geography	D. Spevec, R. Vuk	1	0	2		3	Elective
	Climate and Tourism	A. Filipčić	2	1	0		3	Elective
	E school of Geography	S. Faivre	0	0	3		3	Elective
	Introduction to Astronomy	K. Pavlovski	2	1	0		3	Elective



	LIST OF REQUIRED COURSES									
Year of study: 2 <sup>nd</sup>										
Semester: 4 <sup>th</sup>										
MODULE	COURSE	COURSE TEACHER	L	S	Е	e- learning	ECTS	Required/ elective		
	Sociology of Education	B. Baranović	2	0	0		4	Required		
	Elective Pedagogical-Psychological- Methodological Subject 3	See PedPsyMet Elect. Subs. Table					3	Required		
	Master Thesis with defence*						23	Required		

\*Lecturer at the students' choice. The Graduate/Diploma Seminar encompasses choice of mentor/supervisor, consultations with the supervisor on the theme of the Diploma Seminar, compilation of the Diploma Seminar concept and mandatory submission of the Diploma paper theme, after which the chosen supervisor shall confirm with his/her signature in the student's Index/Graduation Book that obligations have been fulfilled. For basic guidelines on the Diploma Exam see the Lecture Schedule and the Dept. of Geography Internet pages.

	LIST OF PEDAGOGICAL, PSYHOLOGICAL AND METHODICAL COURSES								
Year of study: 1 <sup>st</sup> and 2 <sup>nd</sup>									
Semester: 1 <sup>st</sup> and 3 <sup>rd</sup>									
MODULE	COURSE	COURSE TEACHER	L	S	Е	e- learning	ECTS	Required/ elective	
	Prevention of Bullying and Hazardous Behaviour *	T. Ljubin Golub	1	1	0		3	Elective	
	Socially Unacceptable Behaviour	T. Ljubin Golub	1	1	0		3	Elective	
	Competition in Geography	R. Vuk	0	2	0		3	Elective	
	Violence against Children I*	V. Bilić	1	1	0		3	Elective	



	LIST OF PEDAGOGICAL, PSYHO	LOGICAL AND METHODICAL COURSES						
Year of study: 2 <sup>nd</sup>								
Semester: 4 <sup>m</sup>						_		Dequired/
MODULE	COURSE	COURSE TEACHER	L	S	Е	e- learning	ECTS	Required/ elective
	Teacher Education in Europe**	D. Miljković	1	1	0		3	Elective
	Class-room Management	D. Miljković	2	2	0		4	Elective
	Prevention of Bullying and Hazardous Behaviour *	T. Ljubin Golub	1	1	0		4	Elective
	Violence against Children II*	V. Bilić	2	1	0		3	Elective

\*If the subjects are enrolled in for the Winter Semester, they may not be enrolled in for the Summer Semester.

\*\*This is the subject does not perform in the 2014/2015 academic year



 Table 2. Course description

## **REQUIRED COURSES**

1. GENERAL INFORMATION						
1.1. Course teacher	Zoran Curić	1.6. Year of the study programme	1 <sup>st</sup>			
1.2. Name of the course	Teaching Methodology of Geography I	1.7. Credits (ECTS)	7			
1.3. Associate teachers		1.8. Type of instruction (number of hours L + S + E + e-learning)	60+0+0+0 (4+0+0+0)			
1.4. Study programme (undergraduate, graduate, integrated)	Graduate University Study in GEOGRAPHY, Course: EDUCATION	1.9. Expected enrolment in the course	25			
1.5. Status of the course	Required	1.10. Level of application of e-learning (level 1, 2, 3), percentage of online instruction (max. 20%)	1			
2. COUSE DESCRIPTION	-	-	-			
2.1. Course objectives	Obtaining of competences for teaching geo	graphy in primary and secondary schools.				
2.2. Course enrolment requirements and entry competences required for the course	d _					
2.3. Learning outcomes at the level of the programme to which the course contributes	- use of knowledge in solving the problems	evelopment of skills on how to present profess				
<ul> <li>Having attended the course and passed the exam the students will be able to: <ul> <li>define the geography teaching methodology, understand and explain modern concept of school geography</li> <li>obtain the purposes and tasks of teaching geography through learning results</li> <li>define the teaching plan, programme and curriculum</li> <li>distinguish all kinds of teaching methods and aspects of work in teaching geography and use them in the teaching procedure</li> <li>organize and realize teaching geography out of the classroom</li> <li>define and distinguish the teaching principles and organize a teaching period</li> </ul> </li> </ul>						



			ng pupils and use them in teach d the rules in the sphere of educ		phy	
2.5. Course content broken down in detail by weekly class schedule (syllabus)	<ol> <li>Introductory lecture.</li> <li>Geography as a school sub.</li> <li>Contemporary concept of set</li> <li>Aims and psychological pressored.</li> <li>General and detailed currice</li> <li>Teaching means and equipe</li> <li>Multimedia in geography teat</li> <li>Forms of work and coopera</li> <li>Teaching methods.</li> <li>Fieldwork and excursions</li> <li>Fieldwork and excursions</li> <li>Critical thinking in geography teat</li> <li>Organizing a school lecture</li> <li>Work with gifted school-ch</li> <li>Written preparation for per</li> <li>Examination and evaluatio</li> <li>Pedagogical documentatio</li> <li>Collection of laws on school</li> </ol>	chool geogr erequisites f ula for geog ment. aching. tion in geograph by teaching aching. e. graphy teac ildren. forming a s in of pupils. non-verbal	for geographical education. graphy teaching. graphy teaching. hy teaching. g. hing. chool lecture. behaviour of teachers.			
2.6. Format of instruction:	X lectures seminars and workshops exercises on line in entirety partial e-learning field work		<ul> <li>independent assignments</li> <li>X multimedia and the interne</li> <li>laboratory</li> <li>work with mentor</li> <li>(other)</li> </ul>		2.7. Comments:	
2.8. Student responsibilities	Class attendance, approach to	preliminar	y, written and oral exams.			
2.9. Screening student work (name the	Class attendance	1	Research		Practical training	
proportion of ECTS credits for each	Experimental work		Report		(other)	
activity so that the total number of ECTS	Essay		Seminar essay		(other)	
credits is equal to the ECTS value of the	Tests	2	Oral exam	2	(other)	



course )	Written exam	2	Project		(other)				
2.10. Grading and evaluating student work in class and at the final exam	Class attendance, taking part i	n the discu	ssion during the lecture, evalu	uation of the prelin	ninary, written and o	ral exam results.			
			Title		Number of copies in the library	Availability via other media			
		/uk, R., Vranković, B., Orešić, D., 2015: <i>Geografija na državnoj maturi 2010. – 2012.,</i> Analize i preporuke, Nacionalni centar za vanjsko vrednovanje obrazovanja, Zagreb.							
2.11. Required literature (available in the library and via other media)	Bežen, A., 2008: <i>Metodika – z</i> fakultet, Profil, Zagreb.	•		•	10	Yes			
	Curić, Z., 2000: Suvremeni kor geografskog kongresa, Hrvats	ko geograf	sko društvo, Zagreb, 53-60.	<b>.</b>	10	Yes			
	Matas, M., 1998: <i>Metodika nas</i> društvo, Zagreb.	10	Yes						
	Matijević, M., 2004: Ocjenjivan				10	Yes			
	Zakonski propisi i pravilnici o o	0,	, ,		-	Yes			
	Curić, Z., 2001: Multimedija u nastavi geografije, <i>Metodika</i> 2-3 (2001), vol. 2., Učiteljska akademija Sveučilišta u Zagrebu, Zagreb, 251-256. Curić, Z., Vuk, R., 2013: Metodika geografije u sustavu odgoja i obrazovanja, <i>Metodike u suvremenom odgojno-obrazovnom</i> <i>sustavu</i> (ur. Milanović, D., Bežen, A., Domović, V.), Akademija odgojno-obrazovnih znanosti, Zagreb, 165-196.								
	Curić, Z., Vuk, R., Jakovčić, M., 2007: Kurikulumi geografije za obvezno obrazovanje u 11 europskih država – komparativna analiza, <i>Metodika</i> 8 (15), 444-466.								
2.12. Optional literature (at the time of	Kurikulum – teorije, metodolog	iija, sadržaj	<i>i, struktura</i> (ur. Previšić, V.), Š	kolska knjiga, Zag	greb, 2007.				
submission of study programme proposal)	Vuk, R., Curić, Z., 2014: Metodološka pitanja u istraživanjima nastavničkih kompetencija, <i>Zbornik radova Trećeg kongresa geografa Bosne i Hercegovine</i> , Tuzla, 08 10. 10. 2012. (ur. Drešković, N.), Geografsko društvo u Federaciji Bosne i Hercegovine, 117-141.								
	Vuk, R., Jakovčić, M., Curić, Z., 2011: The role of the Croatian Geographical Society in the training and professional development of teachers of geography. In <i>Curriculum making in geography: Edited conference proceedings of the International Geography Union Congress on Geography Education British Sub-committee 2011 Symposium</i> , held at Institute of Education, London, April 18-20 2011, C. P. Whewell, C. Brooks, G. Butt&A. Thurston (Eds), Institute of Education, University of London and International Geographical Union Commission on Geographical Education, London, 231-238.								
	Vuk, R., Curić, Z., 2011: Geog	rafska imer	na u nastavi geografije u osno	ovnim i srednjim šk	kolama, <i>Zbornik rad</i> o	ova s Prvoga			



	nacionalnog znanstvenog savjetovanja o geografskim imenima (Zadar, 23. – 24. listopada 2009.), 93-103., Sveučilište u Zadru i Hrvatsko geografsko društvo, Zadar. Relevant scientific and technical journals.
2.13. Quality assurance methods that ensure the acquisition of exit competences	<ul> <li>Self-evaluation of the teaching process: revision of the teaching purposes, modernization of the course contents, teaching strategies' use, evaluation of the learning results by the students' successfulness analysis (on the basis of their own documentation)</li> <li>University and/or faculty students' questionnaires</li> <li>Questionnaires after employment, i. e. after the first year of work (survey of employment possibilities after the study and progress in profession)</li> <li>Attendance of the professional improvement seminars</li> </ul>
2.14. Other (as the proposer wishes to add)	-



1. GENERAL INFORMATION						
1.1. Course teacher	Neven Hrvatić	1.6. Year of the study programme	1 <sup>st</sup>			
1.2. Name of the course	Methodology of Teaching Pupils with Special Needs	1.7. Credits (ECTS)	4			
1.3. Associate teachers	Marija Bartulović	1.8. Type of instruction (number of hours L + S + E + e-learning)	30+30+0+0 (2+2+0+0)			
1.4. Study programme (undergraduate, graduate, integrated)	Graduate University Study in GEOGRAPHY, Course: EDUCATION	1.9. Expected enrolment in the course	25			
1.5. Status of the course	Required	1.10. Level of application of e-learning (level 1, 2, 3), percentage of online instruction (max. 20%)	1			
2. COUSE DESCRIPTION	•	- · · · ·	•			
2.1. Course objectives	The aim of this course is to introduce students to contemporary theory of special education, inform students about effective ways of teaching children with various types of disabilities in regular educational institutions so that they can provide competent teaching, curriculum design and other educational activities for students with special needs.					
2.2. Course enrolment requirements and entry competences required for the course						
2.3. Learning outcomes at the level of the programme to which the course contributes	Legislation in the field of education. Cognitive abilities and skills: Applying knowledge in determining, definin	gy of geography cation. lated research. nduction, evaluation and administration in scho ng and solving spatial problems of medium-leve into education process, preparation and appro	el complexity.			




	Teaching skills in various teaching forms, methods, techniques and strategies.
	Practical abilities and skills:
	Skills related to the usage of education materials and apparatus.
	Applying methodology in education-related research.
	Generic abilities and skills:
	Conducting literature research and use databases and other information sources.
	Information-technology skills: presentation programmes usage, word-processing and spreadsheet usage, data logging and
	storage, subject-related use of the Internet.
	Functioning effectively as an individual and as a team member.
	Autonomous continuous professional improvement needed in professional development.
	Skills related to the communication process in education.
	Class management.
	Expected learning outcomes relate to the training of students that through independent and critical study of literature and discussions in seminars and field study to master the basic knowledge in the field of special pedagogy, foundation, basic
	conceptual definitions and direct educational activities for geography.
	• The exercise of subject content should provide a comprehensive and systematic overview of methodological procedures with children of special needs in the teaching of geography, as well as their integration / inclusion, within the knowledge of some
	broader areas:
	- Individual similarities and differences in the development of children and youth (intravariability and intervariability),
	- Types of deviations in development and areas of disability,
2.4. Learning outcomes expected at the	- Basic characteristics of children with developmental disabilities, behavioral disorders and gifted children,
level of the course (4 to 10 learning outcomes)	- The position and rights of children with special needs in the system of education in Croatia,
oucomes)	- Pedagogical and methodological procedures in meeting the special needs of children and youth with mental, visual, auditory, physical and combined developmental difficulties and changes in personality conditioned organic and social-emotional
	factors.
	• Summarize basic knowledge and realize comprehensive and systematic insight into Special education, its foundation and
	terminology.
	• Effective and efficient to construct the educational context as an enabling and development, tailored to all students, in relation
	to their abilities, opportunities, needs and interests, and on this basis pursue integrative educational practice.
	<ul> <li>own design, implement and evaluate an integrated curriculum in the context of differentiated approach to students with special needs.</li> </ul>





	<ul> <li>The judgment may critically relationship to the actual achievements of special pedagogy and integrative educational practice in teaching geography.</li> <li>Develop the ability to create pedagogically meaningful activities that contribute to the integration of students with special needs.</li> </ul>					
2.5. Course content broken down in detail by weekly class schedule (syllabus)	<ol> <li>Special Pedagogy Basics: Methodology of teaching children with special needs</li> <li>Individual similarities and differences in child development (intravariability, intervariability)</li> <li>Educational integration</li> <li>Structure of education of children with special needs</li> <li>Models of educational integration</li> <li>Teacher competences</li> <li>Methodology of teaching children with nental disabilities</li> <li>Methodology of teaching children with hearing and seeing Impairment</li> <li>Methodology of teaching children with physical disabilities</li> <li>Methodology of teaching children with special needs in school</li> <li>Exam: Methodology of teaching children with special needs in school</li> <li>Methodology of teaching children with problem behaviour</li> <li>Methodology of teaching thildren with special needs in school</li> <li>Textbooks for students with special needs</li> </ol>					
2.6. Format of instruction:	X lectures X seminars and workshops X exercises on line in entirety partial e-learning X field work		<ul> <li>independent assignm</li> <li>multimedia and the in</li> <li>laboratory</li> <li>work with mentor</li> <li>(other)</li> </ul>		2.7. Comments:	
2.8. Student responsibilities	Regular attendance to courses tests, written and oral exam.	s, seminars	s and practical assignments	, active participa	ation in workshops and field	work, access
2.9. Screening student work (name the proportion of ECTS credits for each activity so that the total number of ECTS credits is equal to the ECTS value of the course )	Class attendance Experimental work Essay Tests Written exam	1	ResearchReportSeminar essayOral examProject	1 1	Practical training (other) (other) (other) (other)	
2.10. Grading and evaluating student	Score on the final exam is dete	ermined or	,	in teaching, ser	( )	ral exams.





work in class and at the final exam						
	Title	Number of copies in the library	Availability via other media			
	Bouillet, D. (2010), Izazovi integriranog odgoja i obrazovanja. Školska knjiga, Zagreb.	10	Yes			
2.11. Required literature (available in the library and via other media)	Hrvatić, N. (2004), Udžbenici za učenike s posebnim potrebama, u: Halačev, S. (ur.), <i>Udžbenik i virtualno okruženje</i> , Zagreb, Školska knjiga.	10	Yes			
	Igrić, LJ. (ur.), (2004): <i>Moje dijete u školi</i> . Zagreb: Ministarstvo obitelji, branitelja i međugeneracijske solidarnosti i Hrvatska udruga za stručnu pomoć djeci s posebnim potrebama "IDEM".	10	Yes			
	Kostelnik, M., Onaga, E., Rohde, B., Whiren, A. (2004), <i>Djeca s posebnim potrebama</i> , Educa, Zagreb.	10	Yes			
	Greenspan, S. I., Wieder, S., 2003: Dijete s posebnim potrebama. Zagreb, Ostvarenje.					
	Hrvatić, N., 2008: Vseživljenjsko izobraževanje - izobraževanje oseb s posebnimi potrebami, <i>Trajnostni razvoj v šoli in vrtcu</i> , Maribor, Zavod Republike Slovenije za šolstvo 1(2):45-50.					
2.12. Optional literature (at the time of	Jensen, E., 2004: <i>Različiti mozgovi, različiti učenici</i> , Zagreb, Educa.					
submission of study programme proposal)	Kiš-Glavaš, I., Fulgosi-Masnjak, R., 2002.: <i>Do prihvaćanja zajedno</i> . Zagreb: Hrvatska udruga za stručnu pomoć djeci s posebnim potrebama "IDEM".					
	Mehringer, A., 2003: <i>Mala specijalna pedagogija</i> , Zagreb, Educa.					
	Zrilić, S., 2011: <i>Djeca s posebnim potrebama u vrtiću i nižim razredima osnovne škole</i> , Zadar, Sveučilište u Zadru.					
	After completion of the semester students evaluate (anonimously):					
	- course contents and coverage of literature,					
	<ul> <li>mode of displaying and explaining the material to be adopted,</li> <li>the time required for learning.</li> </ul>					
2.13. Quality assurance methods that	Teacher submits a report on his course every academic year.					
ensure the acquisition of exit	The report contains:					
competences	- analysis of attendance and student activity in the classroom,					
	- review of course content and comparison with similar courses at other universities,					
	<ul> <li>literature review</li> <li>efficiency in course assignments (success of students on tests and exams)</li> </ul>					
	- possible changes in course content, method of construction and testing					
2.14. Other (as the proposer wishes to add)						



1. GENERAL INFORMATION				
1.1. Course teacher	Tajana Ljubin Golub	1.6. Year of the study programme	1 <sup>st</sup>	
1.2. Name of the course	Fundamentals of Psychology of Education	1.7. Credits (ECTS)	7	
1.3. Associate teachers	-	<ul><li>1.8. Type of instruction (number of hours L</li><li>+ S + E + e-learning)</li></ul>	30+30+0+0 (2+2+0+0)	
1.4. Study programme (undergraduate, graduate, integrated)	Graduate University Study in GEOGRAPHY, Course: EDUCATION	1.9. Expected enrolment in the course	25	
1.5. Status of the course	Required	1.10. Level of application of e-learning (level 1, 2, 3), percentage of online instruction (max. 20%)	1	
2. COUSE DESCRIPTION				
2.1. Course objectives	Students will gain knowledge of the major theories of learning and their application in teaching students. You will acquire the basic knowledge to understand the personality and motivation of students and their potential application in the school environment. You will gain knowledge of individual differences and personality traits are important for academic success and customized school behavior and will know that the skills teachers need to encourage these qualities. Develop the skills to apply this knowledge in working with students for the purpose of adaptation approaches individuality of students and the purpose of education students healthy personality.			
2.2. Course enrolment requirements and entry competences required for the course				
2.3. Learning outcomes at the level of the programme to which the course contributes	-	d improvement of their professional practice ps of practices to individual personality traits stude res for the development of personality.		
2.4. Learning outcomes expected at the level of the course (4 to 10 learning outcomes)	students. The ability to identify and to diffe adjustment of individuality and special nee dyslexic students and gifted students. Und school behavior and academic performance	broach in explaining learning. The ability to appl rentiate the basic personality traits of students. ds students, and basic knowledge of ways to co erstanding the effects of self-concept, self-ester e of students. The ability to observe a variety o ing the role of stress for students and teachers	Understanding the necessity of ustomize hyperactive students, em, self-efficacy, delay and anxiety in f student motivation and knowledge	
2.5. Course content broken down in	Introduction to the Psychology of Educatio	n, subject and methods of this branch of psycho	ology. Approaches to learning.	



detail by weekly class schedule (syllabus)	Classical and instrumental conditioning and application in school. Cognitivist approach and implications for teaching. Socio- Cognitive approach to learning and implications for teaching. The role of intelligence in learning and behavior of students. Methods of teaching. Characteristics of Adolescents and adjustment to teaching. Characteristics of students with special needs and adjustments in teaching. Effect of basic personality dimensions and relevant personality traits (eg, disposal, anxiety, perfectionism) for student behavior and the implications for the role of teachers. Self-concept, self-esteem, self-efficacy and academic success. Motivational aspect of personality and influence on teachers' motivation. Pupils and teachers stress in the school environment.					
2.6. Format of instruction:	<ul> <li>X lectures</li> <li>X seminars and workshops</li> <li>exercises</li> <li>on line in entirety</li> <li>partial e-learning</li> <li>field work</li> </ul>		X independent assignments I multimedia and the intern I laboratory Work with mentor (other)	net	2.7. Comments:	
2.8. Student responsibilities	Regular attendance (lectures a	ind semina	ars), preparation and presentati	on of semina	papers, preliminary ex	am.
2.9. Screening student work (name the	Class attendance	1	Research		Practical training	
proportion of ECTS credits for each	Experimental work		Report		(other)	
activity so that the total number of ECTS	Essay		Seminar essay	2	(other)	
credits is equal to the ECTS value of the	Tests	2	Oral exam		(other)	
course )	Written exam	2	Project		(other)	
2.10. Grading and evaluating student work in class and at the final exam	The rating is formed on the basis of regularity of attendance, success in the independent preparation and presentation of a seminar paper, the success of the colloquia, and success in the final written exam.					
			Title		Number of copies in the library	Availability via other media
2.11 Deguired literature (evoilable in the	Vizek-Vidović, V., Rijavec, M., Vlahović-Štetić, V., Miljković, D. (2014). <i>Psihologija obrazovanja</i> . Zagreb: IEP-VERN'.			10	Yes	
2.11. Required literature (available in the library and via other media)	Andrilović, V., Čudina-Obradović, M. (1996). <i>Psihologija učenja i nastave</i> . Zagreb: Školska knjiga (3-88).			10	Yes	
	Larsen, R.J., Buss, D.M. (2008). <i>Psihologija ličnosti</i> . Jastrebarsko: Naklada Slap (selected chapters)			10	Yes	



2.12. Optional literature (at the time of submission of study programme	Grgin, T. (1997). Edukacijska psihologija. Jastrebarsko: Naklada Slap.
	Fulgosi, A. (1997). Psihologija ličnosti: Teorije i istraživanja. Zagreb: Školska knjiga.
	Zarevski, P. (2007). Psihologija pamćenja i učenja. Jastrebarsko: Naklada Slap.
proposal)	Čudina-Obradović, M. (1991). Nadarenost: razumijevanje, prepoznavanje, razvijanje. Zagreb: Školska knjiga.
	Pervin, L.A., Cervone, D., John, O.P. (2011). Psihologija ličnosti - teorije i istraživanja. Zagreb: Školska knjiga.
2.13. Quality assurance methods that	In accordance with the quality management system of the University of Zagreb, quality and efficiency are monitored self-esteem
ensure the acquisition of exit	of teachers and interviewing participants, and statistical analysis of the performance of students on the basis of data Student
competences	office.
2.14. Other (as the proposer wishes to	
add)	



1. GENERAL INFORMATION			
1.1. Course teacher	Ružica Vuk	1.6. Year of the study programme	1 <sup>st</sup>
1.2. Name of the course	Teaching Methodology of Geography II	1.7. Credits (ECTS)	7
1.3. Associate teachers	-	<ul><li>1.8. Type of instruction (number of hours L</li><li>+ S + E + e-learning)</li></ul>	15+45+0+0 (1+3+0+0)
1.4. Study programme (undergraduate, graduate, integrated)	Graduate University Study in GEOGRAPHY, Course: EDUCATION	1.9. Expected enrolment in the course	25
1.5. Status of the course	Required	1.10. Level of application of e-learning (level 1, 2, 3), percentage of online instruction (max. 20%)	1
2. COUSE DESCRIPTION			
2.1. Course objectives	<ul> <li>Knowledge and application of educational</li> <li>Knowledge and understanding of the less</li> <li>Croatia</li> <li>The ability of planning, programming, preg</li> <li>Preparation of production performance cu</li> <li>Writing independently prepare of lessons</li> <li>Formulation of aims and objectives of tead</li> <li>Selection and application of relevant teads</li> <li>The selection and implementation of effect</li> <li>Preparation, implementation and evaluation</li> <li>Select and use appropriate learning resourt</li> <li>Capability to modern educational technologies</li> <li>Selection and application of multimed</li> <li>Ability of self-administered educational do</li> <li>Development and application of measurer</li> <li>Self-evaluation of teaching</li> </ul>	on plan, geography syllabus and subjects of the paration, implementation and evaluation of teac rriculum in teaching geography ching geography ning strategies, methods, techniques and proce stive forms of work on of field work and excursions urces, creating new teaching tools ogy including technology assisted spatial orient and other information sources in the teaching ge ia in the teaching geography cumentation ment instruments for evaluating student achieve	e curriculum in all types of schools in ching process edures ation eography
	<ul> <li>Evaluation of the curriculum (achievement</li> <li>Development of school curriculum</li> </ul>	t of objectives)	





entry competences required for the	
course	
	Professional knowledge, abilities and skills:
	Knowledge and understanding:
	Principal theories and teaching methodology of geography
	Fundamental methodology in education-related research.
	Legislation in the field of education.
	Cognitive abilities and skills:
	Applying knowledge in determining, defining and solving spatial problems of medium-level complexity.
	Ability to demonstrate the knowledge and understanding of essential facts, principles and theories in geography
	The ability to interpret and discuss actual geography-related problems and processes.
	The ability to transfer scientific information into education process, preparation and appropriate presentation of education materials.
	The ability to evaluate pupils achievements and grade them.
	Geography curriculum and teaching practice evaluation.
2.3. Learning outcomes at the level of	The skills needed for evaluation, interpretation and synthesis of relevant information.
the programme to which the course	Teaching skills in various teaching forms, methods, techniques and strategies.
contributes	
	Practical abilities and skills:
	Modern technology assisted spatial orientation and other skills needed in fieldwork class.
	Skills related to the preparation, performance and evaluation of fieldwork class.
	Recognition and utilization of geographic information.
	Skills related to the usage of education materials and apparatus.
	Applying methodology in education-related research.
	Generic abilities and skills:
	Conducting literature research and use databases and other information sources.
	Information-technology skills: presentation programmes usage, word-processing and spreadsheet usage, data logging and
	storage, subject-related use of the Internet.
	Functioning effectively as an individual and as a team member.
	Autonomous continuous professional improvement needed in professional development.
	Skills related to the communication process in education.



	Class management.				
	After completing and passing the course, students will know and be able to:				
	- Applying the laws and regulations in the particular teacher and school situations				
	- Will be able to distinguish between the structure and content of the geography lesson plan and syllabus in different types of				
	schools in Croatia				
	<ul> <li>Independently plan, program, develop, implement and evaluate educational work (regular classes, extra classes, remedial classes, elective classes, extracurricular activities)</li> </ul>				
	- Performing independently prepare lesson plan and syllabus for all grades that play the geography classes in primary and secondary schools				
	- Autonomous writing independently prepare for all teaching units				
	- Formulate aims and objectives, learning outcomes and tasks for their check in teaching geography for selected teaching units				
2.4. Learning outcomes expected at the	- Select and apply relevant teaching strategies, methods, techniques and procedures				
level of the course (4 to 10 learning	- Select and implement of effective forms of work in geography teaching				
outcomes)	- Prepare, implement and evaluate the fieldwork class and excursion.				
	- Select and use appropriate learning resources, create new teaching tools				
	- Capability to modern educational technology including technology assisted spatial orientation				
	- Find and select reliable databases and other information sources in the teaching geography				
	- Develop and implement of multimedia content in the teaching geography				
	- Capability of self-administered educational documentation				
	- Apply the elements, forms, indicators and assessment criteria of student achievements				
	- Develop and implement measurement instruments for evaluating student achievement				
	- To provide a self-evaluation of the teaching process				
	- Evaluate the curriculum (aims and objectives of teaching geography) at the end of training cycle				
	- Participate in the development and implementation of school curriculum				
	1. Introduction lecture and seminar: objectives and structure of the course, students' responsibilities, literature, evaluating				
	achievements				
	2. Law on Education in Primary and Secondary schools in Croatia, National Curriculum Framework, Manual for professional				
2.5. Course content broken down in	examination, The State Educational Standard, other regulations (on beginning and end of the course, the norm of direct				
detail by weekly class schedule	educational work, the state graduation exam, monitoring and evaluation)				
(syllabus)	3. Plan and syllabus of geography in all types of schools in Croatia and curricular themes: education for citizenship (human				
	legal, political, social, intercultural, economic and environmental dimensions); health, safety and environmental protection;				
	personal and social development; learning to learn; entrepreneurship; use of ICT				
	4. Design lessons plan and syllabus of geography for all grades that play the geography classes in primary and secondary				



	11. Effective forms in the teach	on materia ontent in ge geography chniques in tation of fie ning of geo praphy indiv evaluating	Is and apparatus ography teaching / h the teaching of geography Id work and other forms of teach graphy ridualized and custom applicatio student achievement		y	
2.6. Format of instruction:	X lectures X seminars and workshops exercises		X independent assignments multimedia and the internet laboratory work with mentor (other)		2.7. Comments:	
2.8. Student responsibilities	Regular attendance to courses tests, written and oral exam.	s, seminars	and practical assignments, activ	ve participation	n in workshops and fie	ld work, access
2.9. Screening student work (name the	Class attendance	1	Research		Practical training	
proportion of ECTS credits for each	Experimental work		Report		(other)	
activity so that the total number of ECTS	Essay		Seminar essay	2	(other)	
credits is equal to the ECTS value of the	Tests	1,5	Oral exam	1	(other)	
course )	Written exam	1,5	Project		(other)	
2.10. Grading and evaluating student work in class and at the final exam	Score on the final exam is determined on the basis of achievements in teaching (10 %), seminar paper (20 %), tests (50 %) or written exams (50 %) and the oral exams (20 %).					
2.11. Required literature (available in the	Little Copies in the			Availability via other media		
library and via other media)	Matas, M., 1998: <i>Metodika nas</i> društvo, Zagreb.	stave geog	<i>rafije</i> , drugo izdanje, Hrvatsko ge	eografsko	10	Yes



	Bežen, A., 2008: Metodika - znanost o poučavanju nastavnog predmeta, Profil, Zagreb.	10	Yes		
	Vranković, B., Vuk, R., Šiljković, Ž., 2011: Kvalitativna analiza ispita vanjskoga				
	vrjednovanja obrazovnih postignuća učenika osmih razreda provedenih 2008. godine: geografija i integracija nastavnih sadržaja geografije i povijesti, Nacionalni centar za	10	www.ncvvo.hr		
	vanjsko vrednovanje obrazovanja, Zagreb.				
	Curić, Z., Vuk, R., Jakovčić, M., 2007: Kurikulumi geografije za obvezno obrazovanje u 11 europskih država – komparativna analiza, <i>Metodika</i> 8 (15), 444-466.	10	Yes		
	Vuk, R., Jakovčić, M., Curić, Z., 2011: The role of the Croatian Geographical Society in the training and professional development of teachers of geography. In <i>Curriculum making in geography: Edited conference proceedings of the International Geography Union Congress on Geography Education British Sub-committee 2011 Symposium</i> , held at Institute of Education, London, April 18-20 2011, C. P. Whewell, C. Brooks, G. Butt&A. Thurston (Eds), Institute of Education, University of London and International Geographical Union Commission on Geographical Education, London, 231-238.	10	Yes		
	Kurikulum – teorije, metodologija, sadržaj, struktura, ur. Previšić, Školska knjiga, 2007.	10	Yes		
	Mattes, W., 2007: Nastavne metode, Naklada Ljevak, Zagreb.	10	Yes		
	Zakonski propisi i pravilnici o odgoju i obrazovanju u Republici Hrvatskoj		www.mzos.hr www.azoo.hr www.asoo.hr www.ncvvo.hr		
	Curić, Z., Vuk, R., 2013: Metodika geografije u sustavu odgoja i obrazovanja, <i>Metodike u s sustavu</i> (ur. Milanović, D., Bežen, A., Domović, V.), Akademija odgojno-obrazovnih znano				
2.12. Optional literature (at the time of	Vuk, R., Curić, Z., 2014: Metodološka pitanja u istraživanjima nastavničkih kompetencija, <i>Zbornik radova Trećeg kongresa geografa Bosne i Hercegovine</i> , Tuzla, 08 10. 10. 2012. (ur. Drešković, N.), Geografsko društvo u Federaciji Bosne i Hercegovine, 117-141.				
2.12. Optional literature (at the time of submission of study programme proposal)	Vuk, R., Vranković, B., Žitnik, Z., 2014: Odnosi uspjeha i strukture pristupnika državne mature iz geografije 2010. godine i upisanih studenata 2010. godine na studijske programe na Geografskom odsjeku PMF-a Sveučilišta u Zagrebu, <i>Zbornik radova Trećeg kongresa geografa Bosne i Hercegovine</i> , Tuzla, 08 10. 10. 2012. (ur. Drešković, N.), Geografsko društvo u Federaciji Bosne i Hercegovine, 225-255.				
	Vuk, R., Vranković, B., Orešić, D., 2015: <i>Geografija na državnoj maturi 2010. – 2012., Analize i preporuke,</i> Nacionalni centar za vanjsko vrednovanje obrazovanja, Zagreb.				
	Vuk, R., Vranković, B., Šiljković, Ž., 2012: Postignuća učenika iz geografije Hrvatske	na ispitima vanjsl	koga vrednovanja i		



	percepcije učenika o geografiji kao nastavnom predmetu u osnovnoj školi, Hrvatski geografski glasnik 74 (1), 213-229.
	Spevec, D., Vuk, R., 2012: Demografski resursi i potencijali te organizacija primarnog obrazovanja u Krapinsko-zagorskoj županiji, <i>Hrvatski geografski glasnik</i> 74 (1), 187-212.
	Vranković, B., Vuk, R., Šiljković, Ž., 2011: Vanjsko vrednovanje postignuća učenika osmih razreda iz domene <i>opća geografija</i> , <i>Hrvatski geografski glasnik</i> 73 (1), 271-289.
	Vuk, R., Vranković, B., 2009: Obrazovna postignuća učenika osmih razreda iz geografije u šk. god. 2007./2008. i stavovi profesora geografije o poučavanju geografskih vještina, <i>Metodika</i> 10 (19), 354-370.
	Vuk, R., 2009: Strategije učenja i poučavanja, Geografski horizont 55/1, 51-58.
	Cohen, L., Manion, L., Morrison, K., 2007: Metode istraživanja u obrazovanju, Naklada Slap, Jastrebarsko.
	Pastuović, N., 1999: <i>Edukologija</i> , Znamen, Zagreb.
	Terhart, E., 2001: <i>Metode poučavanja i učenja</i> , Educa, Zagreb.
	Grgin, T., 2001: <i>Školsko ocjenjivanje znanja</i> , Naklada Slap, Jastrebarsko.
	Matijević, M., 2004: Ocjenjivanje u osnovnoj školi, Tipex, Zagreb.
	Mattes, W., 2007: Rutinski planirati – učinkovito poučavati, Naklada Ljevak, Zagreb.
	Marzano, R. J., Pickering, D. J., Polllock, J. E., 2007: Nastavne strategije, Naklada Ljevak, Zagreb.
	Relevant scientific and technical journals.
	Procedures set forth in the Regulations book and the Reference manual on quality management at the University of Zagreb, and at the Faculty of Science:
2.13. Quality assurance methods that	- student questionnaire at the University and Faculty level
ensure the acquisition of exit	- self-evaluation of courses: modernisation and revision of aims and content of the course, the strategy of teaching and
competences	learning; evaluation of learning outcome by the analysis of student success based on the Student office and our own records - questionnaire after exit of the University: evaluation of graduate education programme
	- interview with tutors in schools -training facility where students perform methodical practice
2.14. Other (as the proposer wishes to	
add)	



1. GENERAL INFORMATION			
1.1. Course teacher	Daria Tot	1.6. Year of the study programme	1 <sup>st</sup>
1.2. Name of the course	Didactics	1.7. Credits (ECTS)	4
1.3. Associate teachers	-	1.8. Type of instruction (number of hours L + S + E + e-learning)	45+0+0+0 (3+0+0+0)
1.4. Study programme (undergraduate, graduate, integrated)	Graduate University Study in GEOGRAPHY, Course: EDUCATION	1.9. Expected enrolment in the course	25
1.5. Status of the course	Required	1.10. Level of application of e-learning (level 1, 2, 3), percentage of online instruction (max. 20%)	1
2. COUSE DESCRIPTION	•		•
2.1. Course objectives	Enable students to explore educational needs, determination of educational objectives (student competencies) organization, implementation and evaluation of educational (teaching) process and student achievement. Acquire competence for independent and effective professional activity.		
2.2. Course enrolment requirements and entry competences required for the course			
2.3. Learning outcomes at the level of the programme to which the course contributes	After completing the program, students will be able to: - to think critically and develop the identity of the teaching profession - self-select strategies that best suit case, the subject and the needs of pupils - planned curriculum and extra-curricular activities - promote the integral development of pupils - respect and acceptance of diversity citizenship and democracy, and reflect their own value framework		
2.4. Learning outcomes expected at the level of the course (4 to 10 learning outcomes)	<ul> <li>After completing and passing the course, students will know and be able to:</li> <li>Applying the laws and regulations in the particular teacher and school situations</li> <li>Will be able to distinguish between the structure and content of the geography lesson plan and syllabus in different types of schools in Croatia</li> <li>Independently plan, program, develop, implement and evaluate educational work (regular classes, extra classes, remedial classes, elective classes, extracurricular activities)</li> <li>Performing independently prepare lesson plan and syllabus for all grades that play the geography classes in primary and</li> </ul>		



	secondary schools	
	- Autonomous writing independently prepare for all teaching units	
	- Formulate aims and objectives of teaching geography for all teaching units	
	- Select and apply relevant teaching strategies, methods, techniques and procedures	
	- Select and implement of effective forms of work in geography teaching	
	- Prepare, implement and evaluate the fieldwork class and excursion.	
	- Select and use appropriate learning resources, create new teaching tools	
	- Capability to modern educational technology including technology assisted spatial orientation	
	- Find and select reliable databases and other information sources in the teaching geography	
	- Develop and implement of multimedia content in the teaching geography	
	- Capability of self-administered educational documentation	
	- Apply the elements, forms, indicators and assessment criteria of student achievements	
	- Develop and implement measurement instruments for evaluating student achievement	
	- To provide a self-evaluation of the teaching process	
	- Evaluate the curriculum (aims and objectives of teaching geography) at the end of training cycle	
	- Participate in the development and implementation of school curriculum	
	Introduction to didactics: defining of the term; founders; tasks (2)	
	The historical development of didactic thinking globally and in Croatia; Didactic; Didactics and other sciences (1)	
	The basic didactic concepts: teaching, education, education, education, education, education process, socialization, education,	
	informal education, self-education, learning, experiential learning (2)	
	Analysis of the current (in) efficiency of education (especially of teaching and learning) and reflect the vision and requirements	
	for quality education (conditions: psychological, pedagogical, organizational programming, methodological, sociological) (1)	
2.5. Course content broken down in	CURRICULUM	
detail by weekly class schedule	The theory of the curriculum (historical approach; determination of the term; curricular plan; system theory and curriculum;	
(syllabus)	theoretical concept of school as a starting point for curriculum; curriculum according to the level of preparation and application)	
	Conceptions of curriculum: humanistic, functionalist, indoor, outdoor (2)	
	The components of the curriculum:	
	- Identifying the educational needs - situational analysis; objectives (outcomes) curriculum - students' key competencies; (3)	
	- The choice and arrangement of teaching content; (1)	
	- Conditions for the implementation of the curriculum and organization of teaching - (teaching methods and strategies -	
	informative) (1)	
	- Evaluation of student achievement and curriculum; curriculum development; Flowchart of curriculum and the curriculum. (3)	



	TEACHING - TEACHING AND LEARNING Teaching factors (student, teacher, teaching programs, educational technology) (1) Communication in the process of teaching and learning (2) Planning and programming; educational tasks (material, functional, educational); Didactic principles (2) Microstructural components (aspects) of teaching: material and technical, psychological, cognitive, methodical (teaching methods) (4) Macro components of teaching and learning: preparation and introduction, reception and processing of teaching content, repetition, practice, evaluation (monitoring, checking, evaluation) (4) Organisational forms of teaching (individual work, pair work, group work, frontal work) (4) Strategies for teaching and learning: learning strategies by detecting and resolving problems; strategies of interactive learning and project work; strategies integrative learning and teaching focused on action; strategy of cooperative forms of learning; strategies mentoring work; strategy teamwork (4) Preparing students and teachers for teaching and learning - the techniques, procedures; Media in Education (2) Alternative approaches to teaching; Successful classroom management and collaboration with parents (3) Evaluation of training-educational results; evaluation of their own work - self-evaluation (3)					
2.6. Format of instruction:	<ul> <li>X lectures</li> <li>seminars and workshops</li> <li>exercises</li> <li>on line in entirety</li> <li>partial e-learning</li> <li>field work</li> </ul>		X independent assignments I multimedia and the intern I laboratory Work with mentor (other)		2.7. Comments:	
2.8. Student responsibilities	Regular attendance to courses, seminars and practical assignments, active participation in workshops and field work, access tests, written and oral exam.					
2.9. Screening student work (name the	Class attendance	0,5	Research		Practical training	
proportion of ECTS credits for each	Experimental work		Report		(other)	0,5
activity so that the total number of ECTS credits is equal to the ECTS value of the course )	Essay		Seminar essay		(other)	
	Tests		Oral exam	1	(other)	
	Written exam	2	Project		(other)	
2.10. Grading and evaluating student work in class and at the final exam	Score on the final exam is determined on the basis of achievements in teaching (10%), seminar paper (20%), tests (50%) or written exams (50%) and the oral exams (20%).					
2.11. Required literature (available in the			Title		Number of	Availability via



library and via other media)		copies in the library	other media	
	Cindrić, M., Miljković, D., Strugar, V. (2010). Didaktika i kurikulum. Zagreb: IEP-D2.	10	Yes	
	Poljak, V. (1991). <i>Didaktika</i> . Zagreb: Školska knjiga.	10	Yes	
	Tot, D. (2013). Kultura samovrednovanja škole i učitelja. Zagreb: Učiteljski fakultet10Sveučilišta u Zagrebu.10		Yes	
	Bognar, L. i Matijević, M. (2002). Didaktika. Zagreb: Školska knjiga.			
2.12. Optional literature (at the time of submission of study programme proposal)	Dryden, G. i Vos, J. (2001). <i>Revolucija u učenju</i> . Zagreb: Educa.			
	Meyer, H. (2002). <i>Didaktika razredne kvake</i> . Zagreb: Educa.			
	Rijavec, M. i Miljković, D. (2010). Pozitivna disciplina u razredu. Zagreb: IEP-D2.			
2.13. Quality assurance methods that	Procedures set forth in the Regulations book and the Reference manual on quality management at the University of and at the Faculty of Science:			
ensure the acquisition of exit - self-evaluation of courses: modernisation and revision of aims and content of the course, the strategy of teaching a				
competences	learning; evaluation of learning outcome by the analysis of student success based on the Student office and our own records - questionnaire after exit of the University: evaluation of graduate education programme			
	- interview with tutors in schools -training facility where students perform methodical practice			
2.14. Other (as the proposer wishes to				
add)				



1. GENERAL INFORMATION			
1.1. Course teacher	Dubravka Miljković	1.6. Year of the study programme	1 <sup>st</sup>
1.2. Name of the course	Communication in Education	1.7. Credits (ECTS)	5
1.3. Associate teachers	Aleksandra Mindoljević Drakulić	1.8. Type of instruction (number of hours L + S + E + e-learning)	30+30+0+0 (2+2+0+0)
1.4. Study programme (undergraduate, graduate, integrated)	Graduate University Study in GEOGRAPHY, Course: EDUCATION	1.9. Expected enrolment in the course	25
1.5. Status of the course	Required	1.10. Level of application of e-learning (level 1, 2, 3), percentage of online instruction (max. 20%)	1
2. COUSE DESCRIPTION			
2.1. Course objectives	<ul> <li>Acquire knowledge about the skills and art of communication, speaking, non-violent and effective communication</li> <li>To develop interview skills, active listening, constructive discussion, keeping the oral presentation - with the application in teaching, communicating with colleagues, parents, students. listed in the expected outcomes</li> </ul>		
2.2. Course enrolment requirements and entry competences required for the course			
2.3. Learning outcomes at the level of the programme to which the course contributes	Professional knowledge, skills and abilities         Knowledge and understanding:         Elements necessary for the preparation, execution, evaluation and administration of teaching geography in elementary and secondary schools.         Appropriate regulations in the field of primary and secondary education.         Cognitive, practical and generic skills and abilities:         The ability to identify and respond to the individual needs of students / persons involved.         Transfer of scientific educational content, preparation and presentation of appropriate educational content.         The skills required for the evaluation, interpretation and synthesis of information and data.         Self-teaching using various forms of teaching, teaching methods and teaching aids and instructional strategies.         Effective communication with all stakeholders in the education system.         Classroom management.		
2.4. Learning outcomes expected at the	Achieving the goals of the subject:		



level of the course (4 to 10 learning	- Apply knowledge of the arts and the art of communication, speaking, conflict resolution and effective communication				
outcomes)	- Apply the skills of conversation, active listening, constructive discussion, oral presentations keeping in communication				
	colleagues, parents, students				
	- Know and apply the appropriate tools t	- Know and apply the appropriate tools to communicate			
	- To apply those skills in personal develo	ppment in everyday life.			
2.5. Course content broken down in detail by weekly class schedule (syllabus)	<ul> <li>To apply those skills in personal development in everyday life.</li> <li>Types and forms of communication (as communication, motivation for communication, verbal and non-verbal, interpersonal, intrapersonal, mass, group ) (1+1)</li> <li>Communication in organizations - schools (Scheme communication, informal, formal, horizontal and vertical, intercultural communication, rumors as a way of communication, organizational climate, building relationships in the classroom ) (1+1)</li> <li>Arguably the presentation (on listeners / audience, first impression, congruency messages, jammers attention, nonverbal communication - mime and gestures, jitters in communication and its prevalence, the most common mistakes in public appearances and presenting, voice and tone, exercise for voice and pronunciation, visit renowned professionals working in electronic media) (2+2)</li> <li>The speech (speech formation, introduction speech, the art of argumentation, ending the speech - peroratio, crescendo, climax, mind-mapping, responding to complaints and criticism); Myths about communication (2+2)</li> <li>Tools of communication (active listening as a precondition for dialogue, paraphrasing, selective listening, communologue, Imago dialogue, establish contacts in class); Metacommunication (definition, gender differences metacommunication, metacommunication in psychology ) (1+1)</li> <li>Assertiveness (definitions, specific techniques of assertive behavior, causes (not) assertiveness, assertive vs. aggressive behavior); Me and You messages (definition, similarities and differences, examples and exercises from educational institutions, role playing using all the tools of communication using the tools of communication (1+1)</li> <li>Pathological types of communication (double bond, destructive mirroring group, a scapegoat in the classroom, silence, alexithymia / dysthymia, elaborate examples of school practice) (1+1)</li> <li>Stress and Communication definition, stages of stress, successful c</li></ul>				
	X lectures	iew, the originality and authenticity, educatio	2.7. Comments:		
2.6. Format of instruction:	X seminars and workshops	multimedia and the internet			
	on line in entirety	work with mentor			



	partial e-learning     field work		(other)			
2.8. Student responsibilities	Regular attendance to courses tests, written and oral exam.	s, seminars	and practical assignments, a	active participation	n in workshops and fie	eld work, access
2.9. Screening student work (name the	Class attendance	1	Research		Practical training	
proportion of ECTS credits for each	Experimental work		Report		(other)	
activity so that the total number of ECTS	Essay		Seminar essay	2	(other)	
credits is equal to the ECTS value of the	Tests		Oral exam	1	(other)	
course )	Written exam	1	Project		(other)	
2.10. Grading and evaluating student work in class and at the final exam	Evaluated the activity of studer and quality in making individua				hod of paper presenta	tion, timeliness
			Title		Number of copies in the library	Availability via other media
2.11. Required literature (available in the library and via other media)	Miljković, D., Lugomer Armano, G., Arnautović, D. i sur., 2005: Ovdje sam, slušam. Zagreb: SUTEKS, pogl. III				10	Yes
	Reardon, K. K., 1998: Interpersonalna komunikacija. Zagreb: Alinea.				10	Yes
	Žižak, A., Vizek Vidović, V., Aj profesionalnom kontekstu. Zag	5	Yes			
2.12. Optional literature (at the time of submission of study programme proposal)	Brajša, P., 1993: <i>Pedagoška komunikologija.</i> Zagreb: Školske novine. Rijavec, M., Miljković, D., 2002: <i>Kako rješavati konflikte</i> ? Zagreb: IEP-D2 & Vern'. Miljković, D., Rijavec, M., 2002: <i>Kako se zauzeti za sebe</i> ? Zagreb: IEP-D2 & Vern'. Miljković, D., Rijavec, M., 2002: <i>Komuniciranje u organizaciji.</i> Zagreb: IEP-D2 & Vern'. Rijavec, M., Miljković, D., 2002: Neverbalna komunikacija. Zagreb: IEP-D2 & Vern'.					
2.13. Quality assurance methods that ensure the acquisition of exit competences	Accordance with the quality management system of the University of Zagreb, quality and efficiency are monitored self-esteem of teachers and interviewing participants, and statistical analysis of the performance of students on the basis of data Student office.					
2.14. Other (as the proposer wishes to add)						



1. GENERAL INFORMATION				
1.1. Course teacher	Ružica Vuk	1.6. Year of the study programme	2 <sup>nd</sup>	
1.2. Name of the course	Geography Teaching Practice	1.7. Credits (ECTS)	8	
1.3. Associate teachers		1.8. Type of instruction (number of hours L + S + E + e-learning)	0+0+90+0 (0+0+6+0)	
1.4. Study programme (undergraduate, graduate, integrated)	Graduate University Study in GEOGRAPHY, Course: EDUCATION	1.9. Expected enrolment in the course	25	
1.5. Status of the course	Required	1.10.Level of application of e-learning (level 1, 2, 3), percentage of online instruction (max. 20%)	1	
2. COUSE DESCRIPTION				
2.1. Course objectives	The course aims are to train students for successful preparation, performing and analysis of geography lessons at school as well as prepare them for lifelong learning.			
2.2. Course enrolment requirements and entry competences required for the course	-			
2.3. Learning outcomes at the level of the programme to which the course contributes	Knowledge and understanding fundamental methodology in education-related research. Knowledge and understanding legislation in the field of education. The ability to transfer scientific information into education process, preparation and appropriate presentation of education materials. Teaching skills in various teaching forms, methods, techniques and strategies. Skills related to the usage of education materials and apparatus.			
2.4. Learning outcomes expected at the level of the course (4 to 10 learning outcomes)	Autonomous continuous professional improvement needed in professional development. After completing and passing the course, students will know and be able to: - Applying the laws and regulations in the particular teacher and school situations - Will be able to distinguish between the structure and content of the geography lesson plan and syllabus in different types of schools in Croatia - Independently plan, program, develop, implement and evaluate educational work (regular classes, extra classes, remedial classes, elective classes, extracurricular activities) - Performing independently prepare lesson plan and syllabus for all grades that play the geography classes in primary and secondary schools			



	- Autonomous writing independ	lently prepare for all teaching units						
	- Formulate aims and objective	es of teaching geography for all teaching u	nits					
	- Select and apply relevant teaching strategies, methods, techniques and procedures							
	- Select and implement of effective forms of work in geography teaching							
	Select and use appropriate learning resources, create new teaching tools							
	- Capability to modern education	onal technology including technology assis	ted spatial orientation					
	- Find and select reliable datab	ases and other information sources in the	teaching geography					
	- Develop and implement of m	ultimedia content in the teaching geograph	У					
	- Capability of self-administere	d educational documentation						
	- Apply the elements, forms, in	pply the elements, forms, indicators and assessment criteria of student achievements revelop and implement measurement instruments for evaluating student achievement						
	- Develop and implement meas							
	- To provide a self-evaluation of	provide a self-evaluation of the teaching process						
	Teaching practice takes place	in selected schools under the expert guida	nce of teachers. Students will:					
	-get to know the school as an organization direct insight into its work							
	-introduce legislation related to education in the Republic of Croatia							
	-be introduced with pedagogical documentation							
	-be introduced with lesson plan and syllabus for all grades that play the geography classes in primary and secondary schools							
2.5. Course content broken down in detail	-meet the organization of geography teaching in school,							
by weekly class schedule (syllabus)	-be familiar with classroom where geography is taught,							
	-attend classes teaching teachers - practitioners (mentors)							
	-prepare, maintain and analyse several lessons							
	-hold a public lesson,							
	-write detailed lesson plans and a log-book in which they will write a short preparation for all teaching hours which were							
	attended.							
		independent assignments	2.7. Comments:					
	X seminars and workshops	multimedia and the internet						
2.6. Format of instruction:	<pre>exercises on line in entirety</pre>	laboratory						
	☐ partial e-learning	X work with mentor						
	ield work	(other)						
	Students are required to perfor	m methodical practice, write a log book of	practice, independently held several lesso	ons of				
2.8. Student responsibilities		and write detailed preparation for each le						
2.9. Screening student work (name the	Class attendance	Research	Practical training	3				



proportion of ECTS credits for each	Experimental work	Report	Log	book	2
activity so that the total number of	Essay	Seminar essay	Less	son plans	3
ECTS credits is equal to the ECTS	Tests	Oral exam		(other)	
value of the course )	Written exam	Project		(other)	
2.10. Grading and evaluating student work in class and at the final exam	(40 %), mark of a log boo	basis of mentor mark (an activity in class, r bk of practice and lesson plans (5 %), rate ark of public lesson (40 %).	•	•	• ,
		Title		Number of copies in the library	Availability via other media
	Matas, M., 1998: <i>Metodil</i> društvo, Zagreb.	ka nastave geografije, drugo izdanje, Hrva	tsko geografsko	10	Yes
2.11. Required literature (available in the	Bežen, A., 2008: <i>Metodil</i> Zagreb.	10	Yes		
library and via other media)	The curricula for geography in primary and secondary schools, textbooks, workbooks, school geographical atlases (mandatory teaching resources) and supplemental instructional funds approved for use in primary and secondary schools of the Republic of Croatian			-	www.ncvvo.hr www.mzos.hr
	Mattes, W., 2007: Nasta	10	-		
	Legislation and Regulation	ons on Education in the Republic of Croati	a.		web MZOS-a, AZOO, ASOO, NCVVO
2.12. Optional literature (at the time of submission of study programme proposal)	Marzano, R. J., Pickering	g, D. J., Polllock, J. E., 2007: Nastavne str	ategije, Naklada Lje	evak, Zagreb.	
2.13. Quality assurance methods that ensure the acquisition of exit competences	Procedures set forth in the Regulations book and the Reference manual on quality management at the University of Zagre and at the Faculty of Science: - student questionnaire at the University and Faculty level - self-evaluation of courses: modernisation and revision of aims and content of the course, the strategy of teaching and learning; evaluation of learning outcome by the analysis of student success based on the Student office and our own recor - interview with tutors in schools-training facility where students perform methodical practice				eaching and
2.14. Other (as the proposer wishes to add)			·		



1. GENERAL INFORMATION				
1.1. Course teacher	Siniša Opić	1.6. Year of the study programme	2 <sup>nd</sup>	
1.2. Name of the course	Methodology of Researching Education	1.7. Credits (ECTS)	4	
1.3. Associate teachers	-	<ul><li>1.8. Type of instruction (number of hours L</li><li>+ S + E + e-learning)</li></ul>	30+0+0+0 (2+0+0+0)	
1.4. Study programme (undergraduate, graduate, integrated)	Graduate University Study in GEOGRAPHY, Course: EDUCATION	1.9. Expected enrolment in the course	25	
1.5. Status of the course	Required	1.10. Level of application of e-learning (level 1, 2, 3), percentage of online instruction (max. 20%)	1	
2. COUSE DESCRIPTION				
2.1. Course objectives	<ol> <li>Understanding of scientific methodology</li> <li>Ability of the research</li> <li>Training for writing scientific and technical article</li> <li>Developing scientific thinking</li> </ol>			
2.2. Course enrolment requirements and entry competences required for the course	-			
2.3. Learning outcomes at the level of the programme to which the course contributes	The subject contributes to the training of students to research methodology in education. The outcomes at the program level: - The ability to write a scientific paper - Understanding and interpretation of scientific results - Drafting research with quantitative and qualitative methodology - The ability to conduct research (methodology)			
2.4. Learning outcomes expected at the level of the course (4 to 10 learning outcomes)	Students will be able to: 1. To write a research or professional work 2. Scientific thinking 3. Conduct our own research 4. Understand and interpret the results of scientific research			
2.5. Course content broken down in	1 The scientific objective and scientific met	hod		



detail by weekly class schedule	2 Theories Research						
(syllabus)	3 Qualitative vs. quantitative pa	aradigm					
	4 Types of educational researc	h					
	5 The sample in the research						
	6 Hypotheses and Variables						
	7 Methods of data collection a	nd instrume	ents				
	8 Type of measurement and m	easuring s	cales				
	9 Research designs						
	10 Draft Experimental Researc	h					
	11 Correlations						
	12 Scientific writing 1						
	13 Scientific writing 2						
	14 Code of Ethics in Research with Children						
	15 Parametric and nonparame	15 Parametric and nonparametric tests					
	<ul> <li>X lectures</li> <li>X seminars and workshops</li> <li>exercises</li> <li>on line in entirety</li> </ul>		X independent assignments I multimedia and the internet I laboratory		2.7. Comments:		
2.6. Format of instruction:							
			work with mentor				
	partial e-learning		(other)				
	☐ field work						
2.8. Student responsibilities	Regular attendance, active par written and oral exam.	ticipation i	n workshops, preparation and p	presentation o	f individual assignment	s and p	orojects,
2.9. Screening student work (name the	Class attendance	0,5	Research	0,5	Practical training		
proportion of ECTS credits for each	Experimental work		Report		(other)		
activity so that the total number of ECTS	Essay		Seminar essay	0,5	(other)		
credits is equal to the ECTS value of the	Tests	1	Oral exam	0,5	(other)		
course )	Written exam	0,5	Project	0,5	(other)		
2.10. Grading and evaluating student	Evaluated the activity of studer	nts in class	es and workshops, quality and	method of pre	esentation of the project	t, regula	arity and
work in class and at the final exam	quality in making individual ass	signments,	achievements in written and or	al exam.			
2.11. Required literature (available in the library and via other media)			Title		Number of copies in the library		lability via er media



	1. Mejovšek, M. (2003). Uvod u metode znanstvenog istraživanja u društvenim i humanističkim znanostima. Jastrebarsko: Naklada Slap.	10	Yes		
	2. Halmi, A. (2005). Strategije kvalitativnih istraživanja u primijenjenim i društvenim znanostima. Jastrebarsko: Naklada Slap.	10	Yes		
	<ol> <li>Kolesarić, V., Petz, B. (2003). <i>Statistički rječnik</i>. Jastrebarsko: Naklada Slap.</li> <li>Petz, B., (1997). <i>Osnove statističke metode za nematematičare</i>. Jastrebarsko: Naklada</li> </ol>	a Slap			
2.12. Optional literature (at the time of submission of study programme proposal)	<ul> <li>3. Milas, G. (2005). <i>Istraživačke metode u psihologiji i drugim društvenim znanostima</i>. Jastrebarsko: Naklada Slap.</li> <li>4. Marusteri, M., Bacarea, V., (2010). Kako odabrati pravi test za procjenu statističke značajnosti razlike između skupina? <i>Biochemia Medica</i> 20(1),15-32.</li> </ul>				
2.13. Quality assurance methods that ensure the acquisition of exit competences	<ul> <li>5. De Vaus, D. (2004). Analyzing Social Science Data: 50 Key Problems in Data Analysis. London: Sage publications.</li> <li>Feedback from students (subject to satisfaction surveys and evaluation of the quality of teachers)</li> <li>Self-assessment of students</li> <li>Feedback from mentors in schools</li> <li>Joint analysis of the realization of the subject with other teachers who teach the same and related courses</li> </ul>				
2.14. Other (as the proposer wishes to add)	Students are expected to elementary literacy (use of word processing programs, program emailing, browsing the internet), and English proficiency.		ations, Excel,		



1. GENERAL INFORMATION			
1.1. Course teacher	Vesna Bilić	1.6. Year of the study programme	2 <sup>nd</sup>
1.2. Name of the course	Pedagogy	1.7. Credits (ECTS)	4
1.3. Associate teachers	-	<ul><li>1.8. Type of instruction (number of hours L</li><li>+ S + E + e-learning)</li></ul>	30+15+0+0 (2+1+0+0)
1.4. Study programme (undergraduate, graduate, integrated)	Graduate University Study in GEOGRAPHY, Course: EDUCATION	1.9. Expected enrolment in the course	25
1.5. Status of the course	Required	1.10. Level of application of e-learning (level 1, 2, 3), percentage of online instruction (max. 20%)	1
2. COUSE DESCRIPTION			
2.1. Course objectives	•	and contents of individual educational areas, an dents and colleagues, and personal developme	
2.2. Course enrolment requirements and entry competences required for the course	-		
2.3. Learning outcomes at the level of the programme to which the course contributes	secondary schools. Appropriate regulations in the field of prima Cognitive abilities and skills: Transfer of scientific educational content, p Assessment of student achievement in tea curriculum. The skills required for the evaluation, interp	ecution, evaluation and administration of teach	icational content . aching and evaluation of the



	Selecting and applying skills in the teaching of relevant teaching materials and aids . The application of appropriate methodologies in the study of education.	
	Generic skills and abilities: The literature search and sources . Efficient work independently and in a team. Individual work needed for professional advancement and professional development. Effective communication with all stakeholders in the education system. Classroom management.	
2.4. Learning outcomes expected at the level of the course (4 to 10 learning outcomes)	<ul> <li>Know the purpose, object and tasks of pedagogy, power and limits of education</li> <li>Distinguish the subjects of education, educational goals and styles of education</li> <li>To understand the tasks and contents of individual Education</li> <li>Applied arts education in teaching, communicating with parents, students and colleagues, and in personal developer</li> </ul>	ment
2.5. Course content broken down in detail by weekly class schedule (syllabus)	<ol> <li>The purpose, object and tasks of pedagogy.</li> <li>The socio-historical dimension of pedagogy.</li> <li>The socio-historical dimension of pedagogy.</li> <li>The power and limits of education.</li> <li>The process of education and subjects.</li> <li>The educational objectives.</li> <li>Styles.</li> <li>Correctional authorities.</li> <li>Communication in Education</li> <li>The basic educational areas (physical, intellectual, moral, social - emotional, professional education).</li> <li>Areas of achieving education (education in the family, preschool, education in school)</li> <li>Methods and tools for education in the classroom.</li> <li>Working with children who are difficult to educate.</li> <li>Social competence and prosocial behavior.</li> <li>Education and media.</li> </ol>	
2.6. Format of instruction:	X lecturesX independent assignments2.7. Comments:X seminars and workshopsImultimedia and the internetImultimedia and the internetX exercisesImultimedia and the internetImultimedia and the internet <tr<tr>Imultimedia and the internetImulti</tr<tr>	



2.8. Student responsibilities	Regular attendance, active pa and term papers, written and c	•	n workshops and exercises, p	reparation and	presentation of individu	al assignments	
2.9. Screening student work (name the	Class attendance	2	Research		Practical training		
proportion of ECTS credits for each	Experimental work		Report		(other)		
activity so that the total number of ECTS	Essay		Seminar essay	0,5	(other)		
credits is equal to the ECTS value of the	Tests		Oral exam	0,5	(other)		
course )	Written exam	1	Project		(other)		
2.10. Grading and evaluating student work in class and at the final exam	On the final exam evaluates the manner of presentation, timelin	•		•			
2.11 Dequired literature (evoilable in the	Title			Number of copies in the library	Availability via other media		
2.11. Required literature (available in the library and via other media)	Miljković, D., 2009: <i>Pedagogija</i> . Zagreb: Društveno veleučilište i Kineziološki fakultet.				10	Yes	
library and via other media)	Gudjons, H., 1994: Pedagogija	10	Yes				
	Vukasović, A., 2001: Pedagog	<i>gija</i> . VII. izd	anje. Zagreb: Hrvatski katoličk	ki zbor «MI».			
2.12. Optional literature (at the time of	Bilić, V., 2004: Fenomen maltretiranja djece: oblici pomoći obitelji i školi. Zagreb: Naklada Ljevak.						
submission of study programme proposal)	Rijavec, M., Miljković, D., 2006: <i>Tko su dobri ljudi</i> . Zagreb: IEP-D2.						
	Silov, M., 2003: <i>Pedagogija</i> . Zagreb: Persona.						
2.13. Quality assurance methods that	In accordance with the quality	manageme	ent system of the University of	f Zagreb, quality	and efficiency are mo	nitored self-esteem	
ensure the acquisition of exit	of teachers and interviewing p	articipants,	and statistical analysis of the	performance of	students on the basis	of data Student	
competences	office.						
2.14. Other (as the proposer wishes to							
add)							



1. GENERAL INFORMATION			
1.1. Course teacher	Branislava Baranović	1.6. Year of the study programme	2 <sup>nd</sup>
1.2. Name of the course	Sociology of Education	1.7. Credits (ECTS)	4
1.3. Associate teachers	Silvia Rogošić	<ul><li>1.8. Type of instruction (number of hours L</li><li>+ S + E + e-learning)</li></ul>	30+0+0+0 (2+0+0+0)
1.4. Study programme (undergraduate, graduate, integrated)	Graduate University Study in GEOGRAPHY, Course: EDUCATION	1.9. Expected enrolment in the course	25
1.5. Status of the course	Required	1.10. Level of application of e-learning (level 1, 2, 3), percentage of online instruction (max. 20%)	1
2. COUSE DESCRIPTION			
2.1. Course objectives	functions and characteristics of the moder the knowledge to understand the importan	bciological theoretical approaches and methods in educational system and their micro sociologic ice of social context and the ways of its impact of c working environment of teachers / teachers	al process; 2. train students to apply
2.2. Course enrolment requirements and entry competences required for the course	-		
2.3. Learning outcomes at the level of the programme to which the course contributes	<ul> <li>Knowledge and understanding of the corr</li> <li>The development of cognitive abilities an presentation of educational content; evalue</li> <li>The development of generic competencie</li> <li>Search and literature sources,</li> <li>Information-technology skills: the use of provide the collection and storage of data, the use of the collection work independently and in a team</li> </ul>	d skills: the transfer of scientific educational cor ation of teaching and geography curricula. es and skills: presentation software, use software for word pro he Internet,	ntent, preparation and proper
2.4. Learning outcomes expected at the level of the course (4 to 10 learning	5	he main theoretical approaches and methods o explain basic social function of school education	



outcomes)	occupational structure of society, reproduction of the social structure, cultural transmission, etc.); 3. apply the acquired theoretical and methodological knowledge in the analysis of the impact of social context on the functioning and developmen the educational system, schools and classes; 4. be trained to develop cooperation between school and social environment i which the school operates; 5. adopt a democratic system of values and teach and act in accordance with it (democracy, interculturalism, tolerance, human rights, social equality, gender equality, the rule of law, etc.); 6. will be trained to participate the development of the school as stimulating social environment and efficient labour institutions.	in
2.5. Course content broken down in detail by weekly class schedule (syllabus)	<ol> <li>The subject of sociology of education and basic theoretical and methodological approaches to the study of education (functionalism, Marxism, neo-Marxism, social constructivism, social interactionism, postmodernism, deconstructionism, etc.)</li> <li>Social functions of education (socialization, profession / occupation, cultural transmission, social control, selection and allocation, etc.);</li> <li>Education and reproduction of social inequality (education and social structure of society);</li> <li>Education, cultural capital and the reproduction of social inequality;</li> <li>Social equality and educational chances socially marginalized groups (equality of access, participation and educational attainment).</li> <li>National Minorities and Education in Croatia;</li> <li>Education and service of the education system;</li> <li>Class as a micro - social system;</li> <li>Development and structure of the education system.</li> <li>European integration and education systems in Europe (old and new EU member states)</li> <li>National and school curriculum in Croatia;</li> <li>National and school curriculum in Croatia;</li> <li>Company of knowledge, processes of globalization and changes in educational policy and educational systems;</li> <li>Educational and school curriculum in the context of globalization and European integration.</li> </ol>	.);
2.6. Format of instruction:	X lectures       X independent assignments       2.7. Comments:         X seminars and workshops       Imultimedia and the internet       Imultimedia and the internet         Imultimedia and the internet       Imultimedia and the internet       Imultimedia and the internet         Imultimedia and the internet       Imultimedia and the internet       Imultimedia and the internet         Imultimedia and the internet       Imultimedia and the internet       Imultimedia and the internet         Imultimedia and the internet       Imultimedia and the internet       Imultimedia and the internet         Imultimedia and the internet       Imultimedia and the internet       Imultimedia and the internet         Imultimedia and the internet       Imultimedia and the internet       Imultimedia and the internet         Imultimedia and the internet       Imultimedia and the internet       Imultimedia and the internet         Imultimedia and the internet       Imultimedia and the internet       Imultimedia and the internet         Imultimedia and the internet       Imultimedia and the internet       Imultimedia and the internet         Imultimedia and the internet       Imultimedia and the internet       Imultimedia and the internet         Imultimedia and the internet       Imultimedia and the internet       Imultimedia and the internet         Imultimedia and the internet       Imultimedia and the internet       Imu	
2.8. Student responsibilities	Attendance at lectures and activities; attendance and activity in the workshops; attendance at seminars and activities; writin and presentation of a seminar paper; written exam (oral, if necessary).	וg



2.9. Screening student work (name the	Class attendance	1	Research	1	Practical training	
proportion of ECTS credits for each	Experimental work		Report		(other)	
activity so that the total number of ECTS	Essay		Seminar essay	0,4	(other)	
credits is equal to the ECTS value of the	Tests		Oral exam		(other)	
course )	Written exam	1,6	Project		(other)	
2.10. Grading and evaluating student work in class and at the final exam	Classes are interactive so that students are expected to actively participate in lectures and workshops. To arrive at lectures, workshops and seminars is the development of a professional attitude towards work commitments and evaluates arrival at each mention a form of teaching. Term papers are written on topics chosen by the students and expose it orally to the students and teachers. All the above elements are included in the final assessment. Arrival and participation in all forms of teaching and writing seminar papers represent a prerequisite for the written exam, which is taken at the end of the semester. Students must be present at least 70 % of classes. If a student does not pass the written exam will have the opportunity to repair. At the final assessment affects 40 % written, 10 %, term paper, 50 % attendance (lectures, seminars and workshops).					
			Title		Number of copies in the library	Availability via other media
2.11. Required literature (available in the library and via other media)	Haralambos, M., Holborn, M., marketing.	10	Yes			
	Pastuović, N., 1999: Edukologija. Integrativna znanost o sustavu cjeloživotnog obrazovanja i odgoja. Zagreb: Znamen.				10	Yes
2.12. Optional literature (at the time of submission of study programme proposal)	<ul> <li>Baranović, B. (ur.), 2006: Nacionalni kurikulum za obvezno obrazovanje u Hrvatskoj: Različite perspektive. Zagreb: Institut za društvena istraživanja;</li> <li>Cifrić, I., 1990: Ogledi iz sociologije obrazovanja, Školske novine, Zagreb;</li> <li>Demaine, J. (ed.), 2001: Sociology of Education Today, Palgrave publishers;</li> <li>Flere, S. (ur.), 1986: Proturječja suvremenog obrazovanja. Ogledi iz sociologije obrazovanja. Zagreb: RZ RKSSO;</li> <li>Vidović, V. V. (ur.), 2005: Cjeloživotno obrazovanje učitelja i nastavnika: Višestruke perspektive. Zagreb: Institut za društvena istraživanja.</li> </ul>					
2.13. Quality assurance methods that ensure the acquisition of exit competences	Self-assessments and teacher survey participants and statistical analysis of the performance of students on the basis of data Student office.					
2.14. Other (as the proposer wishes to add)						



# **GEOGRAPHICAL ELECTIVE COURSES**

1. GENERAL INFORMATION					
1.1. Course teacher	Zoran Stiperski	1.6. Year of the study programme	1 <sup>st</sup> and 2 <sup>nd</sup>		
1.2. Name of the course	Geographic Aspect of Globalization	1.7. Credits (ECTS)	3		
1.3. Associate teachers		1.8. Type of instruction (number of hours L + S + E + e-learning)	(30+15+0+0) 2+1+0+0		
1.4. Study programme (undergraduate, graduate, integrated)	Graduate University Study in GEOGRAPHY, Course: EDUCATION	1.9. Expected enrolment in the course	15		
1.5. Status of the course	Elective	1.10. Level of application of e-learning (level 1, 2, 3), percentage of online instruction (max. 20%)	1		
2. COUSE DESCRIPTION	-				
2.1. Course objectives	Understanding the phenomenon of globalization from various aspects, economical, political, social. Considering the processes of globalization that in particular concern Croatia. The course contributes to the development of professional competence in geography science, the development of competence for independent research and creating the foundation for work in education system.				
2.2. Course enrolment requirements and entry competences required for the course					
2.3. Learning outcomes at the level of the programme to which the course contributes	The course contributes to understanding of the economic and geographic systems and models, development factors and dynamics and structure of the global economy and geography theories Course contributes to: - understanding of the economic and geographic systems and models, development factors, dynamics and structure of the global economy and geography theories - the development of cognitive, practical and generic competencies and skills: Application of knowledge in determining, identifying and solving problems of medium spatial complexity. Knowledge representation and understanding essential facts, concepts, principles and theories of globalization. Interpretation and discussion of relevant geographic phenomena and processes – phenomenon of globalization. Transfer scientific into educational content, preparation and presentation of content regarding globalization. Recognition and usage of geographic information regarding globalization. Searching literature and resources on globalization. Work effectively, independently and in a team.				



	Independent work required for	•				
2.4. Learning outcomes expected at the level of the course (4 to 10 learning outcomes)	-compare the state of the world -explain the formation, bounda -compare state-triad (trinity), an -extract and compare the weak -explore, explain and present r -the role of international organi - position of individual business	ries and bas nalyse and i knesses of g ise factors d izations (suc	sic features of the global econo interpret the foundation of their global periphery (Latin America of East Asia ch as GATT, WTO, IMF, World	omy economic po a, Africa and E Bank) on the	ower in the world Eastern Europe)	
2.5. Course content broken down in detail by weekly class schedule (syllabus)	<ol> <li>The diversity of countries and</li> <li>Economic systems in the word</li> <li>Political and social systems in</li> <li>Global economy - formation</li> <li>Global economy - boundaries</li> <li>Global economy - validity</li> <li>The role of GATT, WTO, IMF</li> <li>Relation between global economy</li> <li>The new global strategy for the new global strategy for the strategy for strategy for the strategy for the strategy for the strategy</li></ol>	d economic rld n the world s and World nomy and n he business esources fo in a global der the influ der the influ der the influ	development Bank to globalized society ational state s unit and international organiza r the global economy (example economy ience of globalization (the powe ience of globalization (weakness ience of globalization (new cha	ations e petroleum) er of the Trini sses of periph illenges: the E everal cities: f	nery: Latin America, Africa, BRIC countries) financial centres (exchang	Eastern
2.6. Format of instruction:	X lectures X seminars and workshops exercises on line in entirety partial e-learning field work		<ul> <li>independent assignments</li> <li>multimedia and the interned all laboratory</li> <li>work with mentor</li> <li>(other)</li> </ul>		2.7. Comments:	
2.8. Student responsibilities	Attending classes and seminar	rs regularly.	Written seminar based on indi	vidually colled	cted and analysed literatur	е.
2.9. Screening student work (name the proportion of ECTS credits for each	Class attendance Experimental work	0,5	Research Report		Practical training (other)	



activity so that the total number of ECTS	Essay		Seminar essay	0,5	(other)			
credits is equal to the ECTS value of the	Tests		Oral exam	1	(other)			
course )	Written exam	1	Project		(other)			
2.10. Grading and evaluating student work in class and at the final exam	_	ne final grade is determined on the basis of the seminar evaluation, colloquium results, written and oral exams. All elements o /aluation except colloquium must be positive.						
2.11. Required literature (available in the			Title		Number of copies in the library	Availability via other media		
library and via other media)	Stiperski, Z., 2014: Internal co Department of Geography, Fa		• · ·	f Globalization,	10	Yes		
	J. Stiglitz: Uspjeh globalizacije	, Algoritan	n, Zagreb, 2009.		10	Yes		
2.12. Optional literature (at the time of submission of study programme proposal)	Dicken, P., 2003: <i>Global shift</i> , Guilford Press, N. York, London. Ohmae, K., 2005: <i>Nova globalna pozornica: izazovi i prilike u svijetu bez granica</i> , Mate, Zagreb. Thomas L. Friedman, 2003: <i>Lexus i maslina - Razumijevanje globalizacije</i> . Izvori. Zagreb. Hill, C. W. L., 2001: <i>Global Business Today</i> , McGraw-Hill. Lester C. Thurow, 1997: <i>Budućnost kapitalizma - Kako današnje gospodarske snage oblikuju sutrašnji svijet</i> . Mate. Zagreb.							
2.13. Quality assurance methods that ensure the acquisition of exit competences	The procedures listed in the Rule Book and the Manual of Quality Management at the University of Zagreb and the Faculty of Science: - University and college student survey - Self-evaluation of teaching: updating and revising the aims and subjects of course; updating teaching and learning strategies; evaluation of learning outcomes by analysing students' performance based on the personal data and data of the Student Administration Office - Exit polls: evaluation of graduate study - Interview with mentors in school where students perform their methodical practice							
2.14. Other (as the proposer wishes to add)								



1. GENERAL INFORMATION			
1.1. Course teacher	Dane Pejnović	1.6. Year of the study programme	1 <sup>st</sup> and 2 <sup>nd</sup>
1.2. Name of the course	Geography of Southeast Europe	1.7. Credits (ECTS)	3
1.3. Associate teachers	-	1.8. Type of instruction (number of hours L + S + E + e-learning)	45+0+0+0 (3+0+0+0)
1.4. Study programme (undergraduate, graduate, integrated)	Graduate University Study in GEOGRAPHY, Course: EDUCATION	1.9. Expected enrolment in the course	15
1.5. Status of the course	Elective	1.10. Level of application of e-learning (level 1, 2, 3), percentage of online instruction (max. 20%)	1
2. COUSE DESCRIPTION			
2.1. Course objectives	Acquiring knowledge, skills and attitudes a	about the geographical reality of Southeast Euro	ppe
2.2. Course enrolment requirements and entry competences required for the course	-		
2.3. Learning outcomes at the level of the programme to which the course contributes	Elements and factors in physical geograph The role of population in processes and fu Urban and rural spatial systems, their inte Systems and models in economic geograph Factors of development and characteristic impacts of relationship of transport and oth Processes in political geography, with emp Geographic aspects of socio-cultural procession	neories. d current investigations in its field. Jes. elements and contents of geographical maps. by and their interrelationship in geosystems on v inctional spatial organization. rrelationship and structural and functional chara oby: structure, dynamics and development facto s of transportation modes, transportation netwo her economic activities. obasis on globalisation and integration processe esses. and factors of natural environment and society.	cteristics. Ins on various spatial levels. rks, dynamics of transportation flows,



	Cognitive, practical and generic skills and abilities:         Application of knowledge in identifying, defining and solving spatial problems medium complexity.         Displaying the knowledge and understanding of essential facts and concepts of regional geography of Southeast Europe.         Interpretation and discussion of current relevant geographic phenomena and processes in South Eastern Europe.         Transfer of scientific content of the South-East Europe in the teaching of geography in primary and secondary schools.         Skills in the evaluation, interpretation and synthesis of information and data from regional geography.         Recognition and use of geographic information about Southeast Europe.         The literature search and sources of regional geography of Southeast Europe.         Work effectively, independently and in a team.         Individual work required for professional advancement and professional development.
2.4. Learning outcomes expected at the level of the course (4 to 10 learning outcomes)	Ability to: - Explain the concepts, approaches and methods of regional geography - Explain the particularities of Southeast Europe in the regional structure of Europe - Explain the heterogeneous spatial structure of Southeast Europe - Explain the causes of delayed state-formation of the Region in the European context - Explain the differences in the structure of population, level of development and spatial organization between states of the Region - Explain the relationships and processes among the peoples and countries of Southeast Europe - Affirm the forms of cooperation that contribute to the European integration process - Affirm an active role of Croatia as a linking factor of regional cooperation in Southeast Europe - Evaluate the educational potential of the course contents
2.5. Course content broken down in detail by weekly class schedule (syllabus)	<ol> <li>Introduction         <ul> <li>Scientific basis of regional geography</li> <li>Explanation of basic conceptual categories (Southeast Europe, the Balkans, the Western Balkans)</li> <li>The geographical location Regions</li> </ul> </li> <li>Basic natural and geographical features         <ul> <li>Macro relief structure</li> <li>Climate-ecological characteristics</li> <li>Hydrographic features</li> </ul> </li> <li>Shistorical and geographical development and political genesis South East Europe</li> <li>Basics of historical and geographical development</li> <li>Political genesis and processes of territorialization</li> <li>Contemporary socio-geographic characteristics and problems of Southeast Europe</li> <li>The structure of population and demographic characteristics</li> </ol>



- Mosaic cultural and geographical structure (Ethnic and religious composition)     - Economic and social structure     - Critical points     5 Fundamentals of regional isolation and the regional structure of South East Europe     - Basics of regional isolation     - Critical analysis of "regions" with respect to the criteria of the geographical regionalization (physiognomic, traditional,     cultural and geographic, political and geographic region)     - Modern regional structure of Southeastern Europe (Eastern, Southern and Western Balkans)     6 Member of the eastern Balkans (1) (Romania)     - The basic geographic features (geographic location, population structure, resource base and economy, spatial and     functional organization, specific spatial development issues)     7 The eastern Balkans (2) (Bulgaria)     - The basic geographic features (geographic location, population structure, resource base and economy, spatial and     functional organization, specific spatial development issues)     8 Member of the southern Balkans (Greece)     - The basic geographic features (geographic location, population structure, resource base and economy, spatial and     functional organization, specific spatial development issues)     9 Member of the Western Balkans (1) (Serbia)     - The basic geographic features (geographic location, population structure, resource base and economy, spatial and     functional organization, specific spatial development issues)     10 Member of the Western Balkans (2) (Albania)     - The basic geographic features (geographic location, population structure, resource base and economy, spatial and     functional organization, specific spatial development issues)     11 Member of the Western Balkans (2) (Albania)     - The basic geographic features (geographic location, population structure, resource base and economy, spatial and     functional organization, specific spatial development issues)     11 Member of the Western Balkans (3) (Kosov)     - The basic geographic features (geograph	
Critical points     Fundamentals or regional isolation and the regional structure of South East Europe     Basics of regional isolation     Ortical analysis of "regions" with respect to the criteria of the geographical regionalization (physiognomic, traditional, cultural and geographic, political and geographic region)     Modem regional structure of Southeastern Europe (Eastern, Southern and Western Balkans)     Modem regional structure of Southeastern Europe (Eastern, Southern and Western Balkans)     Modem regional structure of Southeastern Europe (Eastern, Southern and Western Balkans)     Modem regional organization, specific spatial development issues)     The basic geographic features (geographic location, population structure, resource base and economy, spatial and functional organization, specific spatial development issues)     The basic geographic features (geographic location, population structure, resource base and economy, spatial and functional organization, specific spatial development issues)     Member of the Western Balkans (Greece)     The basic geographic features (geographic location, population structure, resource base and economy, spatial and functional organization, specific spatial development issues)     Member of the Western Balkans (I (Kubania)     The basic geographic features (geographic location, population structure, resource base and economy, spatial and functional organization, specific spatial development issues)     Modem the Western Balkans (I (Kubania)     The basic geographic features (geographic location, population structure, resource base and economy, spatial and functional organization, specific spatial development issues)     Member of the Western Balkans (I (Kubania)     The basic geographic features (geographic location, population structure, resource base and economy, spatial and functional organization, specific spatial development issues)     Member of the Western Balkans (I (Kosovo)     The basic geographic features (geographic location, population structu	<ul> <li>Mosaic cultural and geographical structure (Ethnic and religious composition)</li> </ul>
<ul> <li>5 Fundamentals of regional isolation and the regional structure of South East Europe <ul> <li>Basics of regional isolation</li> <li>Critical analysis of "regions" with respect to the criteria of the geographical regionalization (physiognomic, traditional, cultural and geographic, political and geographic region)</li> <li>Modern regional structure of Southeastern Europe (Eastern, Southern and Western Balkans)</li> </ul> </li> <li>6 Member of the eastern Balkans (1) (Romania)</li> <li>The basic geographic features (geographic location, population structure, resource base and economy, spatial and functional organization, specific spatial development issues)</li> <li>7 The eastern Balkans (2) (Bulgaria)</li> <li>The basic geographic features (geographic location, population structure, resource base and economy, spatial and functional organization, specific spatial development issues)</li> <li>8 Member of the southern Balkans (Greece)</li> <li>The basic geographic features (geographic location, population structure, resource base and economy, spatial and functional organization, specific spatial development issues)</li> <li>9 Member of the Western Balkans (1) (Serbia)</li> <li>The basic geographic features (geographic location, population structure, resource base and economy, spatial and functional organization, specific spatial development issues)</li> <li>10 Member of the Western Balkans (2) (Albania)</li> <li>The basic geographic features (geographic location, population structure, resource base and economy, spatial and functional organization, specific spatial development issues)</li> </ul> 11 Member of the Western Balkans (3) (Kosovo) <ul> <li>The basic geographic features (geographic location, population structure, resource base and economy, spatial and functional organization, specific spatial development issues)</li> </ul> 12 Member of the Western Balkans (3) (Kosovo) <ul> <li>The basic geographic features (geographic location, population structure, resource base and economy, spatial a</li></ul>	- Economic and social structure
<ul> <li>Basics of regional isolation</li> <li>Critical analysis of "regions" with respect to the criteria of the geographical regionalization (physiognomic, traditional, cultural and geographic policial and geographic region)</li> <li>Modern regional structure of Southeastern Europe (Eastern, Southern and Western Balkans)</li> <li>Member of the eastern Balkans (1) (Romania)</li> <li>The basic geographic features (geographic location, population structure, resource base and economy, spatial and functional organization, specific spatial development issues)</li> <li>The basic geographic features (geographic location, population structure, resource base and economy, spatial and functional organization, specific spatial development issues)</li> <li>Member of the southern Balkans (Greece)</li> <li>The basic geographic features (geographic location, population structure, resource base and economy, spatial and functional organization, specific spatial development issues)</li> <li>Member of the Western Balkans (1) (Serbia)</li> <li>The basic geographic features (geographic location, population structure, resource base and economy, spatial and functional organization, specific spatial development issues)</li> <li>Member of the Western Balkans (2) (Albania)</li> <li>The basic geographic features (geographic location, population structure, resource base and economy, spatial and functional organization, specific spatial development issues)</li> <li>Member of the Western Balkans (3) (Kosvo)</li> <li>The basic geographic features (geographic location, population structure, resource base and economy, spatial and functional organization, specific spatial development issues)</li> <li>Member of the Western Balkans (3) (Kosvo)</li> <li>The basic geographic features (geographic location, population structure, resource base and economy, spatial and functional organization, specific spatial development issues)</li> <li>Member of the Western Balkans (4) (Macedonia)<!--</th--><th>- Critical points</th></li></ul>	- Critical points
<ul> <li>Critical analysis of "regions" with respect to the criteria of the geographical regionalization (physiognomic, traditional, cultural and geographic, political and geographic region)</li> <li>Modern regional structure of Southerset Teurope (Eastern, Southern and Western Balkans)</li> <li>Member of the eastern Balkans (1) (Romania)</li> <li>The basic geographic features (geographic location, population structure, resource base and economy, spatial and functional organization, specific spatial development issues)</li> <li>The eastern Balkans (2) (Bulgaria)</li> <li>The basic geographic features (geographic location, population structure, resource base and economy, spatial and functional organization, specific spatial development issues)</li> <li>Member of the southern Balkans (Greece)</li> <li>The basic geographic features (geographic location, population structure, resource base and economy, spatial and functional organization, specific spatial development issues)</li> <li>Member of the Western Balkans (1) (Serbia)</li> <li>The basic geographic features (geographic location, population structure, resource base and economy, spatial and functional organization, specific spatial development issues)</li> <li>Member of the Western Balkans (2) (Albania)</li> <li>The basic geographic features (geographic location, population structure, resource base and economy, spatial and functional organization, specific spatial development issues)</li> <li>Member of the Western Balkans (2) (Albania)</li> <li>The basic geographic features (geographic location, population structure, resource base and economy, spatial and functional organization, specific spatial development issues)</li> <li>Member of the Western Balkans (3) (Kosovo)</li> <li>The basic geographic features (geographic location, population structure, resource base and economy, spatial and functional organization, specific spatial development issues)</li> <li>Member of the Western Balkans (3) (Kosovo)</li> <li>The basic geographic features (geographic location, p</li></ul>	5 Fundamentals of regional isolation and the regional structure of South East Europe
<ul> <li>cultural and geographic, political and geographic region) <ul> <li>Modem regional structure of Southeastern Europe (Eastern, Southern and Western Balkans)</li> <li>6 Member of the eastern Balkans (1) (Romania)</li> <li>The basic geographic features (geographic location, population structure, resource base and economy, spatial and functional organization, specific spatial development issues)</li> <li>7 The eastern Balkans (2) (Bulgaria)</li> <li>The basic geographic features (geographic location, population structure, resource base and economy, spatial and functional organization, specific spatial development issues)</li> <li>8 Member of the southern Balkans (Greece)</li> <li>The basic geographic features (geographic location, population structure, resource base and economy, spatial and functional organization, specific spatial development issues)</li> <li>9 Member of the Western Balkans (1) (Serbia)</li> <li>The basic geographic features (geographic location, population structure, resource base and economy, spatial and functional organization, specific spatial development issues)</li> <li>10 Member of the Western Balkans (2) (Albania)</li> <li>The basic geographic features (geographic location, population structure, resource base and economy, spatial and functional organization, specific spatial development issues)</li> <li>10 Member of the Western Balkans (2) (Albania)</li> <li>The basic geographic features (geographic location, population structure, resource base and economy, spatial and functional organization, specific spatial development issues)</li> <li>11 Member of the Western Balkans (3) (Kosovo)</li> <li>The basic geographic features (geographic location, population structure, resource base and economy, spatial and functional organization, specific spatial development issues)</li> <li>12 Member of the Western Balkans (4) (Macedonia)</li> <li>The basic geographic features (geographic location, population structure, resource base and economy, spatial and functional organization, specific spatial</li></ul></li></ul>	- Basics of regional isolation
<ul> <li>Modern regional structure of Southeastern Europe (Eastern, Southern and Western Balkans)</li> <li>6 Member of the eastern Balkans (1) (Romania)</li> <li>The basic geographic features (geographic location, population structure, resource base and economy, spatial and functional organization, specific spatial development issues)</li> <li>7 The eastern Balkans (2) (Bulgaria)</li> <li>The basic geographic features (geographic location, population structure, resource base and economy, spatial and functional organization, specific spatial development issues)</li> <li>8 Member of the southern Balkans (Greece)</li> <li>The basic geographic features (geographic location, population structure, resource base and economy, spatial and functional organization, specific spatial development issues)</li> <li>9 Member of the Western Balkans (1) (Serbia)</li> <li>The basic geographic features (geographic location, population structure, resource base and economy, spatial and functional organization, specific spatial development issues)</li> <li>10 Member of the Western Balkans (2) (Albania)</li> <li>The basic geographic features (geographic location, population structure, resource base and economy, spatial and functional organization, specific spatial development issues)</li> <li>11 Member of the Western Balkans (3) (Kosovo)</li> <li>The basic geographic features (geographic location, population structure, resource base and economy, spatial and functional organization, specific spatial development issues)</li> <li>12 Member of the Western Balkans (4) (Macedonia)</li> <li>The basic geographic features (geographic location, population structure, resource base and economy, spatial and functional organization, specific spatial development issues)</li> <li>12 Member of the Western Balkans (4) (Macedonia)</li> <li>The basic geographic features (geographic location, population structure, resource base and economy, spatial and functional organization, specific spatial development issues)</li> <li>13 States of the Western Balkans (</li></ul>	- Critical analysis of "regions" with respect to the criteria of the geographical regionalization (physiognomic, traditional,
<ul> <li>6 Member of the eastern Balkans (1) (Romania) <ul> <li>The basic geographic features (geographic location, population structure, resource base and economy, spatial and functional organization, specific spatial development issues)</li> <li>7 The eastern Balkans (2) (Bulgaria) <ul> <li>The basic geographic features (geographic location, population structure, resource base and economy, spatial and functional organization, specific spatial development issues)</li> </ul> </li> <li>8 Member of the southern Balkans (Greece) <ul> <li>The basic geographic features (geographic location, population structure, resource base and economy, spatial and functional organization, specific spatial development issues)</li> <li>9 Member of the Western Balkans (1) (Serbia) <ul> <li>The basic geographic features (geographic location, population structure, resource base and economy, spatial and functional organization, specific spatial development issues)</li> </ul> </li> <li>9 Member of the Western Balkans (2) (Albania) <ul> <li>The basic geographic features (geographic location, population structure, resource base and economy, spatial and functional organization, specific spatial development issues)</li> </ul> </li> <li>10 Member of the Western Balkans (2) (Albania) <ul> <li>The basic geographic features (geographic location, population structure, resource base and economy, spatial and functional organization, specific spatial development issues)</li> </ul> </li> <li>11 Member of the Western Balkans (3) (Kosovo) <ul> <li>The basic geographic features (geographic location, population structure, resource base and economy, spatial and functional organization, specific spatial development issues)</li> </ul> </li> <li>12 Member of the Western Balkans (4) (Macedonia) <ul> <li>The basic geographic features (geographic location, population structure, resource base and economy, spatial and functional organization, specific spatial development issues)</li> </ul> </li> <li>12 Member of the Western Balkans (5) (Konovo) <ul> <li>The basi</li></ul></li></ul></li></ul></li></ul>	cultural and geographic, political and geographic region)
<ul> <li>The basic geographic features (geographic location, population structure, resource base and economy, spatial and functional organization, specific spatial development issues)</li> <li>The basic geographic features (geographic location, population structure, resource base and economy, spatial and functional organization, specific spatial development issues)</li> <li>8 Member of the southern Balkans (Greece) <ul> <li>The basic geographic features (geographic location, population structure, resource base and economy, spatial and functional organization, specific spatial development issues)</li> <li>9 Member of the Vestern Balkans (1) (Serbia) <ul> <li>The basic geographic features (geographic location, population structure, resource base and economy, spatial and functional organization, specific spatial development issues)</li> </ul> </li> <li>9 Member of the Western Balkans (1) (Serbia) <ul> <li>The basic geographic features (geographic location, population structure, resource base and economy, spatial and functional organization, specific spatial development issues)</li> <li>10 Member of the Western Balkans (2) (Albania) <ul> <li>The basic geographic features (geographic location, population structure, resource base and economy, spatial and functional organization, specific spatial development issues)</li> </ul> </li> <li>11 Member of the Western Balkans (3) (Kosovo) <ul> <li>The basic geographic features (geographic location, population structure, resource base and economy, spatial and functional organization, specific spatial development issues)</li> </ul> </li> <li>12 Member of the Western Balkans (4) (Macedonia) <ul> <li>The basic geographic features (geographic location, population structure, resource base and economy, spatial and functional organization, specific spatial development issues)</li> </ul> </li> <li>13 Member of the Western Balkans (4) (Macedonia) <ul> <li>The basic geographic features (geographic location, population structure, resource base and economy, spatial and functional organiz</li></ul></li></ul></li></ul></li></ul>	- Modern regional structure of Southeastern Europe (Eastern, Southern and Western Balkans)
functional organization, specific spatial development issues) 7 The eastern Balkans (2) (Bulgaria) - The basic geographic features (geographic location, population structure, resource base and economy, spatial and functional organization, specific spatial development issues) 8 Member of the southern Balkans (Greece) - The basic geographic features (geographic location, population structure, resource base and economy, spatial and functional organization, specific spatial development issues) 9 Member of the Western Balkans (1) (Serbia) - The basic geographic features (geographic location, population structure, resource base and economy, spatial and functional organization, specific spatial development issues) 10 Member of the Western Balkans (2) (Albania) - The basic geographic features (geographic location, population structure, resource base and economy, spatial and functional organization, specific spatial development issues) 11 Member of the Western Balkans (3) (Kosovo) - The basic geographic features (geographic location, population structure, resource base and economy, spatial and functional organization, specific spatial development issues) 12 Member of the Western Balkans (4) (Macedonia) - The basic geographic features (geographic location, population structure, resource base and economy, spatial and functional organization, specific spatial development issues) 13 States of the Western Balkans (5) (Montenegro) - The basic geographic features (geographic location, population structure, resource base and economy, spatial and functional organization, specific spatial development issues) 13 States of the Western Balkans (5) (Montenegro) - The basic geographic features (geographic location, population structure, resource base and economy, spatial and functional organization, specific spatial development issues) 13 States of the Western Balkans (5) (Montenegro) - The basic geographic features (geographic location, population structure, resource base and economy, spatial and functional organization, specific spa	6 Member of the eastern Balkans (1) (Romania)
<ul> <li>7 The eastern Balkans (2) (Bulgaria) <ul> <li>The basic geographic features (geographic location, population structure, resource base and economy, spatial and functional organization, specific spatial development issues)</li> <li>8 Member of the southern Balkans (Greece) <ul> <li>The basic geographic features (geographic location, population structure, resource base and economy, spatial and functional organization, specific spatial development issues)</li> <li>9 Member of the Western Balkans (1) (Serbia) <ul> <li>The basic geographic features (geographic location, population structure, resource base and economy, spatial and functional organization, specific spatial development issues)</li> </ul> </li> <li>10 Member of the Western Balkans (2) (Albania) <ul> <li>The basic geographic features (geographic location, population structure, resource base and economy, spatial and functional organization, specific spatial development issues)</li> </ul> </li> <li>10 Member of the Western Balkans (2) (Albania) <ul> <li>The basic geographic features (geographic location, population structure, resource base and economy, spatial and functional organization, specific spatial development issues)</li> </ul> </li> <li>11 Member of the Western Balkans (3) (Kosovo) <ul> <li>The basic geographic features (geographic location, population structure, resource base and economy, spatial and functional organization, specific spatial development issues)</li> <li>12 Member of the Western Balkans (4) (Macedonia) <ul> <li>The basic geographic features (geographic location, population structure, resource base and economy, spatial and functional organization, specific spatial development issues)</li> </ul> </li> <li>12 Member of the Western Balkans (4) (Macedonia) <ul> <li>The basic geographic features (geographic location, population structure, resource base and economy, spatial and functional organization, specific spatial development issues)</li> </ul> </li> <li>13 States of the Western Balkans (5) (Montenegro) <ul> <li>The basic ge</li></ul></li></ul></li></ul></li></ul></li></ul>	- The basic geographic features (geographic location, population structure, resource base and economy, spatial and
<ul> <li>The basic geographic features (geographic location, population structure, resource base and economy, spatial and functional organization, specific spatial development issues)</li> <li>8 Member of the southern Balkans (Greece) <ul> <li>The basic geographic features (geographic location, population structure, resource base and economy, spatial and functional organization, specific spatial development issues)</li> <li>9 Member of the Western Balkans (1) (Serbia) <ul> <li>The basic geographic features (geographic location, population structure, resource base and economy, spatial and functional organization, specific spatial development issues)</li> </ul> </li> <li>9 Member of the Western Balkans (2) (Albania) <ul> <li>The basic geographic features (geographic location, population structure, resource base and economy, spatial and functional organization, specific spatial development issues)</li> </ul> </li> <li>10 Member of the Western Balkans (2) (Albania) <ul> <li>The basic geographic features (geographic location, population structure, resource base and economy, spatial and functional organization, specific spatial development issues)</li> </ul> </li> <li>11 Member of the Western Balkans (3) (Kosovo) <ul> <li>The basic geographic features (geographic location, population structure, resource base and economy, spatial and functional organization, specific spatial development issues)</li> </ul> </li> <li>12 Member of the Western Balkans (4) (Macedonia) <ul> <li>The basic geographic features (geographic location, population structure, resource base and economy, spatial and functional organization, specific spatial development issues)</li> </ul> </li> <li>13 States of the Western Balkans (5) (Montenegro) <ul> <li>The basic geographic features (geographic location, population structure, resource base and economy, spatial and functional organization, specific spatial development issues)</li> </ul> </li> <li>13 States of the Western Balkans (5) (Montenegro) <ul> <li>The basic geographic features (geographic loca</li></ul></li></ul></li></ul>	functional organization, specific spatial development issues)
functional organization, specific spatial development issues) 8 Member of the southern Balkans (Greece) - The basic geographic features (geographic location, population structure, resource base and economy, spatial and functional organization, specific spatial development issues) 9 Member of the Western Balkans (1) (Serbia) - The basic geographic features (geographic location, population structure, resource base and economy, spatial and functional organization, specific spatial development issues) 10 Member of the Western Balkans (2) (Albania) - The basic geographic features (geographic location, population structure, resource base and economy, spatial and functional organization, specific spatial development issues) 10 Member of the Western Balkans (3) (Kosovo) - The basic geographic features (geographic location, population structure, resource base and economy, spatial and functional organization, specific spatial development issues) 11 Member of the Western Balkans (3) (Kosovo) - The basic geographic features (geographic location, population structure, resource base and economy, spatial and functional organization, specific spatial development issues) 12 Member of the Western Balkans (4) (Macedonia) - The basic geographic features (geographic location, population structure, resource base and economy, spatial and functional organization, specific spatial development issues) 13 States of the Western Balkans (5) (Montenegro) - The basic geographic features (geographic location, population structure, resource base and economy, spatial and functional organization, specific spatial development issues) 13 States of the Western Balkans (5) (Montenegro) - The basic geographic features (geographic location, population structure, resource base and economy, spatial and functional organization, specific spatial development issues)	7 The eastern Balkans (2) (Bulgaria)
<ul> <li>8 Member of the southern Balkans (Greece) <ul> <li>The basic geographic features (geographic location, population structure, resource base and economy, spatial and functional organization, specific spatial development issues)</li> <li>9 Member of the Western Balkans (1) (Serbia)</li> <li>The basic geographic features (geographic location, population structure, resource base and economy, spatial and functional organization, specific spatial development issues)</li> <li>10 Member of the Western Balkans (2) (Albania)</li> <li>The basic geographic features (geographic location, population structure, resource base and economy, spatial and functional organization, specific spatial development issues)</li> <li>10 Member of the Western Balkans (2) (Albania)</li> <li>The basic geographic features (geographic location, population structure, resource base and economy, spatial and functional organization, specific spatial development issues)</li> <li>11 Member of the Western Balkans (3) (Kosovo)</li> <li>The basic geographic features (geographic location, population structure, resource base and economy, spatial and functional organization, specific spatial development issues)</li> <li>12 Member of the Western Balkans (4) (Macedonia)</li> <li>The basic geographic features (geographic location, population structure, resource base and economy, spatial and functional organization, specific spatial development issues)</li> <li>13 States of the Western Balkans (5) (Montenegro)</li> <li>The basic geographic features (geographic location, population structure, resource base and economy, spatial and functional organization, specific spatial development issues)</li> </ul> </li> </ul>	- The basic geographic features (geographic location, population structure, resource base and economy, spatial and
<ul> <li>The basic geographic features (geographic location, population structure, resource base and economy, spatial and functional organization, specific spatial development issues)</li> <li>9 Member of the Western Balkans (1) (Serbia)</li> <li>The basic geographic features (geographic location, population structure, resource base and economy, spatial and functional organization, specific spatial development issues)</li> <li>10 Member of the Western Balkans (2) (Albania)</li> <li>The basic geographic features (geographic location, population structure, resource base and economy, spatial and functional organization, specific spatial development issues)</li> <li>11 Member of the Western Balkans (3) (Kosovo)</li> <li>The basic geographic features (geographic location, population structure, resource base and economy, spatial and functional organization, specific spatial development issues)</li> <li>11 Member of the Western Balkans (3) (Kosovo)</li> <li>The basic geographic features (geographic location, population structure, resource base and economy, spatial and functional organization, specific spatial development issues)</li> <li>12 Member of the Western Balkans (4) (Macedonia)</li> <li>The basic geographic features (geographic location, population structure, resource base and economy, spatial and functional organization, specific spatial development issues)</li> <li>13 States of the Western Balkans (5) (Montenegro)</li> <li>The basic geographic features (geographic location, population structure, resource base and economy, spatial and functional organization, specific spatial development issues)</li> <li>13 States of the Western Balkans (5) (Montenegro)</li> <li>The basic geographic features (geographic location, population structure, resource base and economy, spatial and functional organization, specific spatial development issues)</li> </ul>	functional organization, specific spatial development issues)
functional organization, specific spatial development issues) 9 Member of the Western Balkans (1) (Serbia) - The basic geographic features (geographic location, population structure, resource base and economy, spatial and functional organization, specific spatial development issues) 10 Member of the Western Balkans (2) (Albania) - The basic geographic features (geographic location, population structure, resource base and economy, spatial and functional organization, specific spatial development issues) 11 Member of the Western Balkans (3) (Kosovo) - The basic geographic features (geographic location, population structure, resource base and economy, spatial and functional organization, specific spatial development issues) 11 Member of the Western Balkans (3) (Kosovo) - The basic geographic features (geographic location, population structure, resource base and economy, spatial and functional organization, specific spatial development issues) 12 Member of the Western Balkans (4) (Macedonia) - The basic geographic features (geographic location, population structure, resource base and economy, spatial and functional organization, specific spatial development issues) 13 States of the Western Balkans (5) (Montenegro) - The basic geographic features (geographic location, population structure, resource base and economy, spatial and functional organization, specific spatial development issues)	8 Member of the southern Balkans (Greece)
<ul> <li>9 Member of the Western Balkans (1) (Serbia)</li> <li>The basic geographic features (geographic location, population structure, resource base and economy, spatial and functional organization, specific spatial development issues)</li> <li>10 Member of the Western Balkans (2) (Albania)</li> <li>The basic geographic features (geographic location, population structure, resource base and economy, spatial and functional organization, specific spatial development issues)</li> <li>11 Member of the Western Balkans (3) (Kosovo)</li> <li>The basic geographic features (geographic location, population structure, resource base and economy, spatial and functional organization, specific spatial development issues)</li> <li>11 Member of the Western Balkans (3) (Kosovo)</li> <li>The basic geographic features (geographic location, population structure, resource base and economy, spatial and functional organization, specific spatial development issues)</li> <li>12 Member of the Western Balkans (4) (Macedonia)</li> <li>The basic geographic features (geographic location, population structure, resource base and economy, spatial and functional organization, specific spatial development issues)</li> <li>13 States of the Western Balkans (5) (Montenegro)</li> <li>The basic geographic features (geographic location, population structure, resource base and economy, spatial and functional organization, specific spatial development issues)</li> </ul>	- The basic geographic features (geographic location, population structure, resource base and economy, spatial and
<ul> <li>The basic geographic features (geographic location, population structure, resource base and economy, spatial and functional organization, specific spatial development issues)</li> <li>10 Member of the Western Balkans (2) (Albania) <ul> <li>The basic geographic features (geographic location, population structure, resource base and economy, spatial and functional organization, specific spatial development issues)</li> <li>11 Member of the Western Balkans (3) (Kosovo) <ul> <li>The basic geographic features (geographic location, population structure, resource base and economy, spatial and functional organization, specific spatial development issues)</li> <li>11 Member of the Western Balkans (3) (Kosovo) <ul> <li>The basic geographic features (geographic location, population structure, resource base and economy, spatial and functional organization, specific spatial development issues)</li> <li>12 Member of the Western Balkans (4) (Macedonia) <ul> <li>The basic geographic features (geographic location, population structure, resource base and economy, spatial and functional organization, specific spatial development issues)</li> </ul> </li> <li>13 States of the Western Balkans (5) (Montenegro) <ul> <li>The basic geographic features (geographic location, population structure, resource base and economy, spatial and functional organization, specific spatial development issues)</li> </ul> </li> </ul></li></ul></li></ul></li></ul>	functional organization, specific spatial development issues)
<ul> <li>functional organization, specific spatial development issues)</li> <li>10 Member of the Western Balkans (2) (Albania) <ul> <li>The basic geographic features (geographic location, population structure, resource base and economy, spatial and functional organization, specific spatial development issues)</li> <li>11 Member of the Western Balkans (3) (Kosovo) <ul> <li>The basic geographic features (geographic location, population structure, resource base and economy, spatial and functional organization, specific spatial development issues)</li> <li>11 Member of the Western Balkans (3) (Kosovo) <ul> <li>The basic geographic features (geographic location, population structure, resource base and economy, spatial and functional organization, specific spatial development issues)</li> <li>12 Member of the Western Balkans (4) (Macedonia) <ul> <li>The basic geographic features (geographic location, population structure, resource base and economy, spatial and functional organization, specific spatial development issues)</li> <li>13 States of the Western Balkans (5) (Montenegro) <ul> <li>The basic geographic features (geographic location, population structure, resource base and economy, spatial and functional organization, specific spatial development issues)</li> </ul> </li> </ul></li></ul></li></ul></li></ul></li></ul>	9 Member of the Western Balkans (1) (Serbia)
<ul> <li>10 Member of the Western Balkans (2) (Albania) <ul> <li>The basic geographic features (geographic location, population structure, resource base and economy, spatial and functional organization, specific spatial development issues)</li> <li>11 Member of the Western Balkans (3) (Kosovo) <ul> <li>The basic geographic features (geographic location, population structure, resource base and economy, spatial and functional organization, specific spatial development issues)</li> <li>12 Member of the Western Balkans (4) (Macedonia) <ul> <li>The basic geographic features (geographic location, population structure, resource base and economy, spatial and functional organization, specific spatial development issues)</li> </ul> </li> <li>13 States of the Western Balkans (5) (Montenegro) <ul> <li>The basic geographic features (geographic location, population structure, resource base and economy, spatial and functional organization, specific spatial development issues)</li> </ul> </li> </ul></li></ul></li></ul>	- The basic geographic features (geographic location, population structure, resource base and economy, spatial and
<ul> <li>The basic geographic features (geographic location, population structure, resource base and economy, spatial and functional organization, specific spatial development issues)</li> <li>11 Member of the Western Balkans (3) (Kosovo) <ul> <li>The basic geographic features (geographic location, population structure, resource base and economy, spatial and functional organization, specific spatial development issues)</li> <li>12 Member of the Western Balkans (4) (Macedonia) <ul> <li>The basic geographic features (geographic location, population structure, resource base and economy, spatial and functional organization, specific spatial development issues)</li> </ul> </li> <li>13 States of the Western Balkans (5) (Montenegro) <ul> <li>The basic geographic features (geographic location, population structure, resource base and economy, spatial and functional organization, specific spatial development issues)</li> </ul> </li> </ul></li></ul>	functional organization, specific spatial development issues)
functional organization, specific spatial development issues) 11 Member of the Western Balkans (3) (Kosovo) - The basic geographic features (geographic location, population structure, resource base and economy, spatial and functional organization, specific spatial development issues) 12 Member of the Western Balkans (4) (Macedonia) - The basic geographic features (geographic location, population structure, resource base and economy, spatial and functional organization, specific spatial development issues) 13 States of the Western Balkans (5) (Montenegro) - The basic geographic features (geographic location, population structure, resource base and economy, spatial and functional organization, specific spatial development issues)	10 Member of the Western Balkans (2) (Albania)
<ul> <li>11 Member of the Western Balkans (3) (Kosovo)</li> <li>The basic geographic features (geographic location, population structure, resource base and economy, spatial and functional organization, specific spatial development issues)</li> <li>12 Member of the Western Balkans (4) (Macedonia)</li> <li>The basic geographic features (geographic location, population structure, resource base and economy, spatial and functional organization, specific spatial development issues)</li> <li>13 States of the Western Balkans (5) (Montenegro)</li> <li>The basic geographic features (geographic location, population structure, resource base and economy, spatial and functional organization, specific spatial development issues)</li> </ul>	
<ul> <li>The basic geographic features (geographic location, population structure, resource base and economy, spatial and functional organization, specific spatial development issues)</li> <li>12 Member of the Western Balkans (4) (Macedonia)</li> <li>The basic geographic features (geographic location, population structure, resource base and economy, spatial and functional organization, specific spatial development issues)</li> <li>13 States of the Western Balkans (5) (Montenegro)</li> <li>The basic geographic features (geographic location, population structure, resource base and economy, spatial and functional organization, specific spatial development issues)</li> <li>13 States of the Western Balkans (5) (Montenegro)</li> <li>The basic geographic features (geographic location, population structure, resource base and economy, spatial and functional organization, specific spatial development issues)</li> </ul>	
functional organization, specific spatial development issues) 12 Member of the Western Balkans (4) (Macedonia) - The basic geographic features (geographic location, population structure, resource base and economy, spatial and functional organization, specific spatial development issues) 13 States of the Western Balkans (5) (Montenegro) - The basic geographic features (geographic location, population structure, resource base and economy, spatial and functional organization, specific spatial development issues)	
<ul> <li>12 Member of the Western Balkans (4) (Macedonia)</li> <li>The basic geographic features (geographic location, population structure, resource base and economy, spatial and functional organization, specific spatial development issues)</li> <li>13 States of the Western Balkans (5) (Montenegro)</li> <li>The basic geographic features (geographic location, population structure, resource base and economy, spatial and functional organization, specific spatial development issues)</li> </ul>	
<ul> <li>The basic geographic features (geographic location, population structure, resource base and economy, spatial and functional organization, specific spatial development issues)</li> <li>13 States of the Western Balkans (5) (Montenegro)</li> <li>The basic geographic features (geographic location, population structure, resource base and economy, spatial and functional organization, specific spatial development issues)</li> </ul>	
functional organization, specific spatial development issues) 13 States of the Western Balkans (5) (Montenegro) - The basic geographic features (geographic location, population structure, resource base and economy, spatial and functional organization, specific spatial development issues)	
<ul> <li>13 States of the Western Balkans (5) (Montenegro)</li> <li>The basic geographic features (geographic location, population structure, resource base and economy, spatial and functional organization, specific spatial development issues)</li> </ul>	
- The basic geographic features (geographic location, population structure, resource base and economy, spatial and functional organization, specific spatial development issues)	
functional organization, specific spatial development issues)	
14 States of the Western Balkans (6) (Bosnia and Herzegovina)	
	14 States of the Western Balkans (6) (Bosnia and Herzegovina)



	<ul> <li>The basic geographical features (geographical location, historical and geographical base development and political genesis, impact War of the 1990s the population structure, spatial and functional organization and development of the country, the problems unfinished political genesis)</li> <li>15 Croatian and South East Europe <ul> <li>Integration-disintegration processes in the region</li> <li>Interactions and issues in relations with neighboring countries</li> <li>Bilateral international cooperation: state and promising opportunities</li> </ul> </li> </ul>						
2.6. Format of instruction:	X lectures seminars and workshops exercises on line in entirety partial e-learning X field work	seminars and workshops       independent assignments       2.7. Comments.         exercises       multimedia and the internet         on line in entirety       X work with mentor         partial e-learning       (other)					
2.8. Student responsibilities	Regular attendance and partic	ipation in th	ematic discussions.				
2.9. Screening student work (name the	Class attendance		Research	P	ractical training		
proportion of ECTS credits for each	Experimental work		Report		(other)		
activity so that the total number of ECTS	Essay		Seminar essay		(other)		
credits is equal to the ECTS value of the	Tests		Oral exam	2	(other)		
course )	Written exam	1	Project		(other)		
2.10. Grading and evaluating student work in class and at the final exam	Regularity of attendance and c	lass partici	pation to 10%, 40% written exa	am, oral exam 50	0%.		
	Title			Number of copies in the library	Availability via other media		
	The completed test materials (script), Zagreb, 2010.				15	yes	
2.11. Required literature (available in the library and via other media)	Todorova, M., 1999: <i>Imaginarni Balkan</i> . Biblioteka XX vek, 103 (ur. I. Čolović), Beograd, 444 str.				5	yes	
	Atlas Europe (urednik: M. Klemenčić), Leksikografski zavod Miroslav Krleža, Zagreb, 1997, 644 str.				10	yes	
	Natek, K., Natek, M., 2000: Dr.	žave svijeta	a 2000. Mozaik knjiga, Zagreb,	704 str.	10	yes	
2.12. Optional literature (at the time of	Magaš, D., 2013: Geografija H	Irvatske, Sv	eučilište u Zadru, Odjel za geo	ografiju, Meridijar	i, Zadar-Samobor.		



submission of study programme	Pavić, R., 2008: Europa: zemljopisni sastav i podjela, Anali Hrvatskoga politološkog društva 2007., Zagreb, 227-247.
proposal)	Topalović, D., 2000: Balkanska Europa: geopolitičke teme, Diorama, Zagreb, 185 str.
	Žuljić, S., 1991: Kritički osvrt na neke zaključke i poruke J. Cvijića u njegovim antropogeografskim istraživanjima, <i>Političko-</i> <i>geografska i demografska pitanja Hrvatske</i> , Savez geografskih društava Hrvatske, Posebna izdanja, sv. 8, Zagreb, 335-380.
	Kaplan, D. R., 1993: Balkan Ghosts: A Journey Through History, St. Martin's Press, New York.
	Interpreting the Balkans, Geographical Intelligence Paper, No 2, Royal Geographical Society, London, 1995.
	Carter, W-F. & Norris, T. H., 1996: The changing shape of the Balkans, UCL Press.
	Dictionaries, Encyclopaedias (Croatian and foreign), scientific and professional journals (Croatian and foreign)
2.13. Quality assurance methods that ensure the acquisition of exit competences	In accordance with the Rule book and Manual of quality management at the University of Zagreb and Faculty of Science.
2.14. Other (as the proposer wishes to add)	



1. GENERAL INFORMATION					
1.1. Course teacher	Dražen Njegač	1.6. Year of the study programme	1 <sup>st</sup> and 2 <sup>nd</sup>		
1.2. Name of the course	Geography of East Asia	1.7. Credits (ECTS)	3		
1.3. Associate teachers	-	1.8. Type of instruction (number of hours L + S + E + e-learning)	30+15+0+0 (2+1+0+0)		
1.4. Study programme (undergraduate, graduate, integrated)	Graduate University Study in GEOGRAPHY, Course: EDUCATION	1.9. Expected enrolment in the course	15		
1.5. Status of the course	Elective	1.10. Level of application of e-learning (level 1, 2, 3), percentage of online instruction (max. 20%)	1		
2. COUSE DESCRIPTION					
2.1. Course objectives		t prosperous areas of the world. Students have ional and global context and, concerning the tre			
2.2. Course enrolment requirements and entry competences required for the course	-				
2.3. Learning outcomes at the level of the programme to which the course contributes	<ul> <li>Professional knowledge, abilities and skills:</li> <li>Knowledge and understanding of:</li> <li>Modern geography and regional specifics of East Asia.</li> <li>Causality relations between the elements and factors of natural environment and societies of East Asia.</li> <li>Political geography of East Asia, with emphasis on globalisation and integration processes.</li> <li>Applying of methodology in geography and current investigations.</li> <li>Cognitive abilities and skills:</li> <li>The ability to interpret and discuss relevant and actual geographic problems and processes in East Asia.</li> <li>The ability to transfer scientific information into education process, preparation and appropriate presentation of education materials.</li> <li>The skills needed for evaluation, interpretation and synthesis of relevant information.</li> <li>Practical abilities and skills:</li> <li>Recognition and utilization of geographic information.</li> <li>Applying appropriate statistic and graphic methods and techniques in analysis and in the presentation of the research results.</li> <li>Applying appropriate maps and cartographic methods and techniques in analysis and in the presentation of the research</li> </ul>				





	results.			
	Generic abilities and skills:			
	Conducting literature research and use databases and other information sources.			
	Autonomous continuous professional improvement needed in professional development.			
	-to compare the physical-geographic and sociogeographic elements and factors and their causality relations on the continental,			
	regional and country levels			
	-to explain the population distribution, to analyse the settlement characteristics and economic activities in East Asia in			
	comparison with the Asian continent			
	-to differentiate urban and rural systems, their structural and functional characteristics			
	-to explain the economical-geographic systems and models, development factors, dynamics and structures of the regional and			
2.4. Learning outcomes expected at the level of the course (4 to 10 learning	national economies			
outcomes)	-to apply the common geographic knowledge to interpret and discuss relevant and actual geographic problems and processes			
oucomes)	in East Asia			
	-to apply appropriate statistic and graphic methods and techniques in analysis and in the presentation of the research results.			
	-to develop the skills needed for presenting scientific contents and stances in written and oral form.			
	-to conduct literature research and use databases and other sources of information.			
	-to develop the skills needed for evaluation, interpretation and synthesis of relevant information.			
	-to transfer scientific information about East Asia into education process			
	1. Physical-geographic characteristics of East Asia.			
	2. Population of East Asia.			
	3. Historical-geographic development.			
	4. Transport-geographic characteristics.			
	5. Economic geography of East Asia.			
	6. Modern processes in East Asia.			
2.5. Course content broken down in	7. Regions of East Asia.			
detail by weekly class schedule	8. China – part 1.			
(syllabus)	9. China – part 2.			
	10. Pacific Rim.			
	11. Japan.			
	12. Korean peninsula (North and South Korea).			
	13. Taiwan.			
	14. Mongolia.			
	15. East Asia and globalization.			

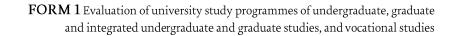


	x lectures x seminars and workshops		independent assignments 2.7. Comments:				
2.6. Format of instruction:	nat of instruction:		multimedia and the intern     laboratory     work with mentor     (other)	atory with mentor			
2.8. Student responsibilities	Regular class attendance, oral	presentatio	on of written essay.	·			
2.9. Screening student work (name the	Class attendance	0,5	Research	F	Practical training		
proportion of ECTS credits for each	Experimental work		Report		(other)		
activity so that the total number of ECTS	Essay		Seminar essay	0,5	(other)		
credits is equal to the ECTS value of the	Tests		Oral exam	1	(other)		
course )	Written exam	1	Project		(other)		
2.10. Grading and evaluating student work in class and at the final exam	The final grade is based on the	The final grade is based on the written exam, oral exam and written essay. Each component has to be evaluated positive				ated positively.	
	Title			Number of copies in the library	Availability via other media		
2.11. Required literature (available in the library and via other media)	de Blij, H. J., Muller, P. O., Nijr John Wiley&Sons, 15 <sup>th</sup> Edition	6	Yes				
	Weightman, B. A., 2002: Drag Southeast Asia, John Wiley &	1	Yes				
	Friganović, M., 1970: Japan –	zemlja gdje	e <i>sunce izlazi</i> , Školska knjiga, Z	Zagreb.			
	Friganović, M., 1978: Narodna Republika Kina, Školska knjiga, Zagreb.						
	Friedmann, J., 2005: China's Urban Transition, University of Minnesota Press.						
2.12. Optional literature (at the time of	Rowe, P. G., 2005: East Asia Modern – Shaping the ContemporaryCity, Reaktion Books.						
submission of study programme proposal)	Zhao Songqiao, 1994: Geography of China – Environment, Resources, Population and Development, John Wiley & Sons inc.						
	P. P. Karan, K. Stapleton (ed.)	: The Japar	nese City, The University Press	s of Kentucky, 1	997.		
	Geography of Japan, Teikoku-	Shoin, 1980	Э.				
	Korea, The Land and People, Kyohaksa, 2000.						



	Der Neue Fischer Weltalmanach.
2.13. Quality assurance methods that	
ensure the acquisition of exit	In accordance with the Rule book and Manual of quality management at the University of Zagreb and the Faculty of Science.
competences	
2.14. Other (as the proposer wishes to	
add)	





1. GENERAL INFORMATION						
1.1. Course teacher	Laura Šakaja	1.6. Year of the study programme	1 <sup>st</sup> and 2 <sup>nd</sup>			
1.2. Name of the course	Geography of Anglo-America	1.7. Credits (ECTS)	3			
1.3. Associate teachers	Lana Slavuj Borčić	1.8. Type of instruction (number of hours $L + S + E + e$ -learning)	30+15+0+0 (2+1+0+0)			
1.4. Study programme (undergraduate, graduate, integrated)	Graduate University Study in GEOGRAPHY, Course: EDUCATION	1.9. Expected enrolment in the course	15			
1.5. Status of the course	Elective	1.10. Level of application of e-learning (level 1, 2, 3), percentage of online instruction (max. 20%)	1			
2. COUSE DESCRIPTION						
<ul><li>2.1. Course objectives</li><li>2.2. Course enrolment</li></ul>	Acquiring knowledge of spatial aspects of recent social, economic and political processes in the United States and Canada. Seminar, that will be based on the statistical analysis of data on population, cities, economy and trade of the United States and Canada, will enable students to apply knowledge gained during study process and to map geographic data. It will also provide insight into North American contemporary data sources and databases.					
requirements and entry competences required for the course						
	Professional knowledge, abilities and	skills:				
	Knowledge and understanding of:					
2.3. Learning outcomes at the level of the programme to which the course contributes	Elements and factors in physical geography and their interrelationship on various spatial levels. Factors and consequences of the spatial distribution of population, settlements and economic activities in North America Urban and rural spatial systems in North America, their interrelationship and structural and functional characteristics Systems and models in economic geography, their structure, dynamics and development factors on various spatial levels. Cognitive, practical and generic abilities and skills:					



		pplying knowledge in determining, defining and solving spatial problems of medium-level complexity.									
	Ability to present knowled	-			• • •						
	Ability to transfer scientific	-									
		e skills needed for evaluation, interpretation and synthesis of relevant information									
	Conducting literature rese										
	Applying appropriate map	s and carto	ographic methods and tee	chniques in	analysis and in the presentation of the re	search results.					
	Knowing and understanding the specificity of territorial development the U.S. and Canada										
	Ability to assess the role of	of various f	actors of the economic g	rowth and se	ocial progress in the United States and C	anada					
2.4. Learning outcomes expected	Ability to detect and analy	se push ar	nd pull factors of internati	onal migrati	on flows						
at the level of the course (4 to 10	Ability to explain the facto	rs of econo	omic development of the	United State	es and Canada						
learning outcomes)	Knowing and understandi	ng of the U	S state structure and ele	ctoral syste	n						
	Knowing and understandi	ng of the o	rigin and essence of con	temporary n	eoliberalism						
	Ability to explain regional differences in North America										
	1. Territory and political be	orders of th	ne United States and Car	nada							
	2-3. Natural regions and their factors										
	4. Climatic features of Nor	rth America	a								
2.5. Course content broken down	5.History of colonization a	nd territori	al expansion. Developme	ent of structu	ire of settlements.						
in detail by weekly class	6. History of international	migration.	Contemporary immigration	on flows. Mu	Itiethnic mosaic. Demographic features.						
schedule (syllabus)	7. Population distribution a	and interna	al Migration								
	8. U.S. state structure, electoral system and foreign policy										
	9 -12. Economy: resources, agriculture, industry, transport										
	13-15. Cultural regions of	the U.S. a	nd Canada.								
	X lectures		X independent assignr	nonte	2.7. Comments:						
	X seminars and workshop	ps	X multimedia and the i								
2.6. Format of instruction:											
	on line in entirety		work with mentor								
	☐ field work (other)										
2.8. Student responsibilities		Class attendance, written seminar essay.									
2.9. Screening student work	Class attendance	0,5	Research		Practical training						
(name the proportion of ECTS	Experimental work	0,0	Report		(other)						
credits for each activity so that	Essay		Seminar essay	0,5	(other)						
the total number of ECTS credits	Tests	0,5	Oral exam	1	(other)						
	1	- / -		L	· · · /	I					



is equal to the ECTS value of the course )	Written exam	0,5	Project		(oth	ner)					
2.10. Grading and evaluating student work in class and at the final exam	Class attendance (lectures and seminars), quality of seminar essay, multimedial presentation of seminar essay, written and oral exams.										
			Title			Number of copies in the library		ity via other nedia			
2.11. Required literature	Getis, A., Getis, J., Quast <i>People,</i> McGraw-Hill Scie		): United States and Ca	anada: The Lai	nd and	2		Yes			
(available in the library and via other media)	Birdsall, S. S., Florin, J., 1 Landscapes of the United china.org.cn/uploads/imag outline_of_us_geography			Yes							
	Agnew, J., Smith, J. (eds), 2002: American Space/American Place: Geographies of the Contemporary United States; London: Routledge, selected chapters.										
2.12. Optional literature (at the	McKnight, T. L., 2003: Regional Geography of the United States and Canada, Prentice Hall.										
time of submission of study programme proposal)	Birdsall, S. S, Palka, E. J., Malimowski, J. C., Price, M. L., 2005: Regional Landscapes of the United States and Canada. John Wiley & Sons, Inc.										
	Hardwick, S. W., Shelley, F. M., Holtgrieve, D. G., 2008: <i>The Geography of North America: environment, political economy and culture.</i> Upper Saddle River: Prentice Hall.										
2.13. Quality assurance methods that ensure the acquisition of exit competences	In accordance with the Ru	In accordance with the Rule book and Manual of quality management at the University of Zagreb and the Faculty of Science.									
2.14. Other (as the proposer wishes to add)											



1. GENERAL INFORMATION						
1.1. Course teacher	Sanja Faivre	1.6. Year of the study programme	1 <sup>st</sup> and 2 <sup>nd</sup>			
1.2. Name of the course	Geography of Latin America	1.7. Credits (ECTS)	3			
1.3. Associate teachers		1.8. Type of instruction (number of hours L + S + E + e-learning)	30+15+0+0 (2+1+0+0)			
1.4. Study programme (undergraduate, graduate, integrated)	Graduate University Study in GEOGRAPHY, Course: EDUCATION	1.9. Expected enrolment in the course	15			
1.5. Status of the course	Elective	1.10. Level of application of e-learning (level 1, 2, 3), percentage of online instruction (max. 20%)	1			
2. COUSE DESCRIPTION						
2.1. Course objectives	The course objectives are: acquiring knowledge from the field of regional geography of Latin America, its physical-geographical and socioeconomic properties and familiarising with the regional division of the area; developing professional competences from the main field of geography; developing competences for the autonomous research and the basis for working in the field of education.					
2.2. Course enrolment requirements and entry competences required for the course						
2.3. Learning outcomes at the level of the programme to which the course contributes	Ability to demonstrate the knowledge and The ability to interpret and discuss actual of The ability to transfer scientific information materials.		theories in geography			





	Generic abilities and skills:				
	Conducting literature research and use databases and other information sources.				
	Information-technology skills: presentation programmes usage, word-processing and spreadsheet usage, data logging and				
	storage, subject-related use of the Internet.				
	Functioning effectively as an individual and as a team member. Autonomous continuous professional improvement needed in professional development.				
	Skills related to the communication process in education.				
	-Understand and explain geographical position, meaning and delimiting Latin America				
	-Explaining physical-geographical elements and factors and their interrelation and geosystem at the level of the continent,				
	particular region and country,				
	-Explaining causes and consequences of the population distribution, explaining the properties of settlements and economic				
2.4. Learning outcomes expected at the	activities in Latin America.				
level of the course (4 to 10 learning	-Differentiating urban and rural spatial systems, their structure and functional meaning,				
outcomes)	-Interpret economic-geographical systems and models, factors of development, dynamics and structure of the economy at the				
	national, regional level and at the level of the continent.				
	-Explaining historical-geographical development and actual geographical properties of Latin America				
	-Apply general geographical knowledge in defining and solving spatial problems in Latin America				
	-Developing skills needed for evaluation, interpretation and synthesis of relevant information.				
	1. Introduction – defining the geographical Realm. Regions of the Realm.				
	2. Physical geography:				
	2.1. Shape and natural characteristics				
	2.2. Geological properties,				
	2.3. Relief,				
	2.4. Climate,				
2.5. Course content broken down in	2.5. Hydrogeographical properties,				
detail by weekly class schedule	2.6. Natural regions.				
(syllabus)	3. Historical Aspects.				
	4. Population patterns. Latin American City.				
	5. Economic patterns.				
	6. Politics and territory.				
	7. Regional division.				
	8. Croatian diaspora in Latin America.				



	X lectures		independent assignments		2.7. Comments:		
2.6. Format of instruction:	X seminars and workshops exercises on line in entirety partial e-learning field work		multimedia and the intern     laboratory     work with mentor     (other)	et			
2.8. Student responsibilities	Regular attendance to courses	egular attendance to courses and making seminar in a written form with oral presentation					
2.9. Screening student work (name the	Class attendance		Research		Practical training		
proportion of ECTS credits for each	Experimental work		Report		(other)		
activity so that the total number of ECTS	Essay		Seminar essay	0.5	(other)		
credits is equal to the ECTS value of the	Tests		Oral exam		(other)		
course )	Written exam	2.5	Project		(other)		
2.10. Grading and evaluating student work in class and at the final exam	The grade at the final exam is exam.	The grade at the final exam is defined on regularity of attendance to courses, on evaluation of the seminar quality and writt exam.					d written
2.11. Required literature (available in the	Title			Number of copies in the library		lability via er media	
library and via other media)	Faivre, S., 2010: Internal script, Geography of Latin America, PMF, GO, Zagreb.				10		Yes
	Clawson, D. L., 2006: Latin America & the Caribbean, McGraw Hill, 422 pp.				5		Yes
2.12. Optional literature (at the time of submission of study programme proposal)	de Blij, H. J., Muller, P. O., 20	Blouet, B. W., Blouet, O.M., 2010: Latin America and the Caribbean: A Systematic and Regional Survey, 6th Edition, Wiley. e Blij, H. J., Muller, P. O., 2011: Geography - Realms, Regions and Concepts, John Wiley&Sons, 15th Edition. Bradshow, M., Dymond, J., White, G., Chacko, E., 2007: World Regional Geography, McGraw Hill, New York.				Wiley.	
2.13. Quality assurance methods that ensure the acquisition of exit competences	Procedures set forth in the Regulations book and the Reference manual on quality management at the University of Zagreb, and at the Faculty of Science: - student questionnaire at the University and Faculty level -auto evaluation of courses: modernisation and revision of aims and content of the course, the strategy of teaching and learning; evaluation of learning outcome by the analysis of student success based on the Student office and our own records -questionnaire after exit of the University: evaluation of Graduate Education Programme						
2.14. Other (as the proposer wishes to add)							



1. GENERAL INFORMATION					
1.1. Course teacher	Anita Filipčić	1.6. Year of the study programme	1 <sup>st</sup> and 2 <sup>nd</sup>		
1.2. Name of the course	Geography of Australia and Oceania	1.7. Credits (ECTS)	3		
1.3. Associate teachers	Mladen Maradin	1.8. Type of instruction (number of hours L + S + E + e-learning)	30+15+0+0 (2+1+0+0)		
1.4. Study programme (undergraduate, graduate, integrated)	Graduate University Study in GEOGRAPHY, Course: EDUCATION	1.9. Expected enrolment in the course	15		
1.5. Status of the course	Elective	1.10. Level of application of e-learning (level 1, 2, 3), percentage of online instruction (max. 20%)	1		
2. COUSE DESCRIPTION					
2.1. Course objectives	importance of Australia in the global world	e geographical specialities of Australia and Oce and the characteristics of economic developme nd other megaregions and to determine the pos	ent. The course helps students to		
2.2. Course enrolment requirements and entry competences required for the course					
2.3. Learning outcomes at the level of the programme to which the course contributes		eric abilities and skills: knowing and understand es of core science and the research work comp	5 5 i 5		
2.4. Learning outcomes expected at the level of the course (4 to 10 learning outcomes)	<ul> <li>Knowledge, understanding and independent explanation of geographical position of Australia and Oceania, phases of settlement, elements and factors of physical geography and their interactions, the continental, regional and country geosystems.</li> <li>Knowing, understanding and independent explanation of physical geography influence on population distribution, settlement features, economic activities and area valorisation.</li> <li>Knowing, understanding and independent explanation of urban and rural spatial systems, shier structure and functions.</li> <li>Knowing, understanding and independent explanation of economic geographical systems and models, developing factors, dynamics and structure of continental, regional and national economies.</li> <li>Knowing, understanding and independent explanation of New Zealand and Oceania features, as well as the importance of Australia and Oceania for global economy.</li> <li>Developing of skills needed for independent logging data, evaluation, explanation and synthesis of relevant informations.</li> </ul>				



2.5. Course content broken down in detail by weekly class schedule (syllabus)	Developing of skills needed fo Application of appropriate stati Developing of skills needed fo 1. Geographical position of Au 2. The settlement of Australia 3. Relief of Australia and Ocea 4. The influence of the relief or 5. The climate and waters of A 6. The climate influence on sp 7. Population of Australia. The 8. The basic demographic indi 9. The Australian cities – the s 10. The Australian economy. T 11. The relations of Australian 12. New Zealand – similarities 13. Population and cities of Ne 14. The New Zealand econom	stic and gra r independe stralia and and Oceani ania. The re n the demog australia. ace valorisa immigratio cators. The pace conce The phases and Asian and differe ew Zealand.	aphic methods for analysis and ent databases use ad literature Oceania. Geographical peripho a. lief development and relief unit graphic and economic develop ation. Drought in Australia. n politics. Croats in Australia and New Z entrating role. in economic development. economies. The economic imp nces to Australia and the rest of	l presentation research. eral quality an ts. ment. Zealand.	n of research work.	vorld.	
2.6. Format of instruction:	<ul> <li>15. Oceania – specifies and ge</li> <li>X lectures</li> <li>X seminars and workshops</li> <li>exercises</li> <li>on line in entirety</li> <li>partial e-learning</li> <li>field work</li> </ul>	15. Oceania – specifies and geographical problems.         X lectures         X seminars and workshops         exercises         on line in entirety         partial e-learning    X independent assignments X multimedia and the internet I laboratory (other)			2.7. Comments:		
2.8. Student responsibilities	Class and presentations attend	dance. Writ	ing and presentation of semina	ar paper.			
2.9. Screening student work (name the proportion of ECTS credits for each activity so that the total number of ECTS credits is equal to the ECTS value of the course )	Class attendance Experimental work Essay Tests Written exam	0.25	Research Report Seminar essay Oral exam Project	0.50	Practical training (other) (other) (other) (other)		
<ul><li>2.10. Grading and evaluating student work in class and at the final exam</li><li>2.11. Required literature (available in the</li></ul>	Attendance and active contribution	ution to clas	· ·	L tation, written	( )	Av	ailability via



library and via other media)		copies in the library	other media			
	Šegota, T., Filipčić, A., 2004: <i>Geografija Australije i Oceanije</i> . Udžbenici Sveučilišta u Zagrebu.II. dopunjeno i izmijenjeno izdanje. Meridijani, Samobor.	10	Yes			
2.12. Optional literature (at the time of	Moran, A., 2005: Australia. Nation, Belonging, and Globalization. Routledge, New York.					
submission of study programme	Hobbs, J. J., 2007: Fundamentals of Wold Regional Geography. Thomson Brooks/Cole, Belmont.					
proposal)	Johnson, D. L. et al, 2010: World Regional Geography. Prentice Hall, New York.					
2.13. Quality assurance methods that ensure the acquisition of exit competences	In accordance with the Rule book and Manual of quality management at the University of	Zagreb and the Fac	ulty of Science.			
2.14. Other (as the proposer wishes to add)						



1. GENERAL INFORMATION					
1.1. Course teacher	Dubravka Spevec, Ružica Vuk	1.6. Year of the study programme	1 <sup>st</sup> and 2 <sup>nd</sup>		
1.2. Name of the course	Computer use in teaching geography	1.7. Credits (ECTS)	3		
1.3. Associate teachers		1.8. Type of instruction (number of hours $L + S + E + e$ -learning)	15+0+30+0 (1+0+2+0)		
1.4. Study programme (undergraduate, graduate, integrated)	Graduate University Study in GEOGRAPHY, Course: EDUCATION	1.9. Expected enrolment in the course	15		
1.5. Status of the course	Elective	1.10. Level of application of e-learning (level 1, 2, 3), percentage of online instruction (max. 20%)	1		
2. COUSE DESCRIPTION					
2.1. Course objectives	<ul> <li>to acquire knowledge and develop skills necessary for computer use in teaching geography</li> <li>to acquire knowledge necessary for information transfer with students through internet</li> <li>to develop critical approach for internet use</li> <li>to develop abilities of application of certain programme packages</li> </ul>				
2.2. Course enrolment requirements and entry competences required for the course	-				
2.3. Learning outcomes at the level of the programme to which the course contributes	Professional knowledge, abilities and skills Knowledge and understanding of: Principal theories of computer use in teaching geography Computer use in education research process. Elements necessary for preparation, performance, evaluation and administration of teaching geography in primary and secondary schools. Cognitive, practical and generic abilities and skills: Applying knowledge in determining, defining and solving spatial problems of medium-level complexity. Ability to demonstrate the knowledge and understanding of essential facts, principles and theories in geography. The ability to interpret and discuss possibilities, limitations, advantages and deficiencies of computer use in teaching geography. The ability to transfer scientific information into education process, preparation and appropriate presentation of education materials by computer use. The ability to evaluate pupils' achievements and grade them.				

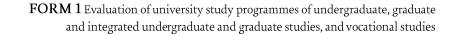


	Teaching skills necessary for e-learning and learning on distance. Recognition and utilization of geographic information. Skills related to the usage of education materials and apparatus. Applying methodology in education-related research. Conducting literature research and use databases and other information sources. Information-technology skills: presentation programmes usage, word-processing and spreadsheet usage, data logging and storage, subject-related use of the Internet. Functioning effectively as an individual and as a team member. Autonomous continuous professional improvement needed in professional development. Skills related to the communication process in education.					
2.4. Learning outcomes expected at the level of the course (4 to 10 learning outcomes)	Class management. Knowledge of computer use areas in teaching geography. Windows Office package use in preparing, performing and analyzing teaching process. Making test items for written exam. Preparing teaching materials for e-learning Learning on distance organisation.					
2.5. Course content broken down in detail by weekly class schedule (syllabus)	1. Computer use areas in teaching geography. 23. Computer use for teaching preparation. 45. Computer use for teaching analysis 6. <i>PowerPoint</i> presentation making 78. Multimedia in teaching geography 910. e-learning (WBL, CBL) 1113. ITS, distributed and learning on distance 1415. Making teaching materials for teaching evaluation					
2.6. Format of instruction:	X lectures X seminars and workshops X exercises On line in entirety partial e-learning field work		X independent assignments multimedia and the internet laboratory work with mentor (other)		2.7. Comments:	
2.8. Student responsibilities	Regular attendance to courses	, seminars	and practical assignments, acc	ess tests, w	ritten and oral exam.	
2.9. Screening student work (name the proportion of ECTS credits for each activity so that the total number of ECTS credits is equal to the ECTS value of the	Class attendance Experimental work Essay Tests	0.2	Research Report Seminar essay Oral exam	0.5	Practical training (other) (other) (other)	1.5



course )	Written exam	0.5	Project		(other)	
2.10. Grading and evaluating student work in class and at the final exam	Regular class attendance, mal are being evaluated.	king indepe	ndent assignments, quality of	practical work and	d the results of writte	en and oral exams
		Title			Number of copies in the library	Availability via other media
2.11. Required literature (available in the library and via other media)	Spevec, D., Vuk, R., 2014: Inte geografije, PMF, Geografski og		-	u nastavi	10	Yes
2.12. Optional literature (at the time of submission of study programme proposal)					1	
2.13. Quality assurance methods that ensure the acquisition of exit competences	Procedures outlined in <i>Regulations and Handbook on the Quality Assurance</i> at the University of Zagreb and the Faculty of Science: - university and faculty student survey - teaching self-evaluation: modernizing and reassessment of course's goals and content, and strategy of teaching and learning; evaluation of learning outcomes by analysis of students level of success according to Student Office data and self-records - outgoing survey: graduate university study evaluation - interview with student supervisors in school-laboratories where students perform their teaching-method practice - surveys done by phone and post after 1 <sup>st</sup> year of teaching (employment monitoring after graduation and observation of their professional successfulness)					
2.14. Other (as the proposer wishes to add)						





1. GENERAL INFORMATION					
1.1. Course teacher	Anita Filipčić	1.6. Year of the study programme	1 <sup>st</sup> and 2 <sup>nd</sup>		
1.2. Name of the course	Climate and tourism	1.7. Credits (ECTS)	3		
1.3. Associate teachers	Mladen Maradin	1.8. Type of instruction (number of hours L + S + E + e-learning)	30+15+0+0 (2+1+0+0)		
1.4. Study programme (undergraduate, graduate, integrated)	Graduate University Study in GEOGRAPHY, Course: EDUCATION	1.9. Expected enrolment in the course	15		
1.5. Status of the course	Elective	1.10. Level of application of e-learning (level 1, 2, 3), percentage of online instruction (max. 20%)	1		
2. COUSE DESCRIPTION					
2.1. Course objectives	The course objective is to get a knowledge about causal relationship between climate and tourism. The students develop the ability of critical thinking, so they can determine the importance of climatic elements for a touristic valorisation in a specific area. The students get and develop the competencies for educational working.				
2.2. Course enrolment requirements and entry competences required for the course					
2.3. Learning outcomes at the level of the programme to which the course contributes	Knowledge and understanding of:         -regional geography of Europe and world regional geography         -interactions between the elements of physical geography         -climate influence on space valorisation         -climate influence on human         Cognitive, practical and generic abilities and skills:         Application of knowledge to detecting, determing and solving space problems of medium-level complexity.         Performance of knowledge and understanding of crucial facts, terms, principles and theories in geography.         Explanation and discussion of climatic features and processes relevant for geography.         Implementation of scientific knowledge about climate and tourism into the educational work, preparing and presentation of educational content.         Use of references and data mining.         Efficient work, independent and as a member of a team.				
2.4. Learning outcomes expected at the	Autonomous continuous professional improvement needed in professional development. Knowing, understanding and independent performing of statistical analyses of climatic data.				



level of the course (4 to 10 learning		•	•		Knowing, understanding and independent explanation of climate-human interaction.				
outcomes)	Knowing, understanding and ir	•	•		lements.				
	Knowing, understanding and ir	•	-						
	Knowing, understanding and ir	ndependent	explanation of influence of rec	cent climatic o	changes on space valorisati	on related to			
	tourism.	urism.							
	1. Climate and tourism develop								
	2. Climate as limited factor in t	ourism							
	3. The global climate system								
	4. Climate (change) and deter	mination of	tourist season						
	5. The economic significance of	of climate s	tability						
	6. The influence of the climate	extremes of	on tourism						
2.5. Course content broken down in	7. Human response to climate								
detail by weekly class schedule	8. Biometeorological indices								
(syllabus)	9. Climatotherapia								
	10. The tourist importance of Solar radiation and insolation								
	11. Importance of winds in tourism								
	12. The air temperature as a tourist (un)convenience								
	13. Importance of precipitations for tourist planning								
	14. Climate consideration in receptive factors planning								
	15. Climate consideration in route making								
	X lectures		independent assignments		2.7. Comments:				
	X seminars and workshops								
2.6. Format of instruction:									
	on line in entirety		work with mentor						
	☐ partial e-learning		(other)						
2.8. Student responsibilities	Attendance to class and prese	ntations, w	iting and presentation of a ser	ninar paper.					
2.9. Screening student work (name the	Class attendance	0.5	Research		Practical training				
proportion of ECTS credits for each	Experimental work		Report		(other)				
activity so that the total number of ECTS	Essay		Seminar essay	0.5	(other)				
credits is equal to the ECTS value of the	Tests		Oral exam		(other)				
course )	Written exam	2.0	Project		(other)				
2.10. Grading and evaluating student	Attendance and active contribution	ution to clas	s, seminar writing and present	ation, written	exam.	•			



work in class and at the final exam					
2.11. Required literature (available in the library and via other media)	Title	Number of copies in the library	Availability via other media		
	Becken, S., Hay, J., 2007: <i>Tourism and Climate Change. Risks and Opportunities</i> . Channel View Publications. 352 pp.		Yes		
	Hall, C. M., Higham, J. E. S. (ed.), 2005: <i>Tourism, Recreation and Climate Control.</i> Multilingual Matters. 309 pp.	5	Yes		
2.12. Optional literature (at the time of submission of study programme proposal)	Articles from relevant publications.				
2.13. Quality assurance methods that ensure the acquisition of exit competences	In accordance with the Rule book and Manual of quality management at the University of Zagreb and the Faculty of Science.				
2.14. Other (as the proposer wishes to add)					



1. GENERAL INFORMATION					
1.1. Course teacher	Sanja Faivre	1.6. Year of the study programme	1 <sup>st</sup> and 2 <sup>nd</sup>		
1.2. Name of the course	E school of Geography	1.7. Credits (ECTS)	3		
1.3. Associate teachers	-	1.8. Type of instruction (number of hours L + S + E + e-learning)	0+45+0+0 (0+3+0+0)		
1.4. Study programme (undergraduate, graduate, integrated)	Graduate University Study in GEOGRAPHY, Course: EDUCATION	1.9. Expected enrolment in the course	15		
1.5. Status of the course	Elective	1.10. Level of application of e-learning (level 1, 2, 3), percentage of online instruction (max. 20%)	1		
2. COUSE DESCRIPTION	-	•			
2.1. Course objectives	The objectives of the courses are: to qualify students, future teachers for working with talented pupils; to qualify student for including Internet in education and learning on distance; to prepare students for integration of higher level education and scientific research with primary and secondary school education through computer technology.				
2.2. Course enrolment requirements and entry competences required for the course					
2.3. Learning outcomes at the level of the programme to which the course contributes					



	storage, subject-related use of the Internet. Functioning effectively as an individual and as a team member. Autonomous continuous professional improvement needed in professional development. Skills related to the communication process in education.							
2.4. Learning outcomes expected at the level of the course (4 to 10 learning outcomes)	-Applying methods and technic -Acquisition, analysis and inter	Planning and realisation of mini scientific projects in collaboration with schools Applying methods and techniques in scientific research Acquisition, analysis and interpretation of quantitative and qualitative geographical information Browsing sources and literature by itself and leading pupils in realisation of mini projects						
2.5. Course content broken down in detail by weekly class schedule (syllabus)	<ul> <li>Contents of E school Geography seminars are connected with all geography fields and are realised throw the following:</li> <li>1. Students participate in realization of the mini scientific projects which take place in the primary and secondary schools joined to E – school project (this includes – providing help in creation of questionnaires for surveys or in mapping during field trip survey, etc.).</li> <li>2. Creation of new project proposals.</li> <li>3. Review of finished mini scientific projects.</li> <li>4. Responding to the students` questions sent by web, using geographical literature, and preparing materials for web publishing.</li> <li>5. Collecting of actual and particularly educational geographical subjects or interesting links and preparation for web.</li> </ul>							
2.6. Format of instruction:				2.7. Comments:				
2.8. Student responsibilities	Attending seminars (80 %) and	d execution	of the above mentioned tasks	(20 %).				
2.9. Screening student work (name the proportion of ECTS credits for each activity so that the total number of ECTS credits is equal to the ECTS value of the course )	Class attendance Experimental work Essay Tests Written exam	1	Research Report Seminar essay Oral exam Project	1	Practical training (other) (other) (other) (other)		1	
2.10. Grading and evaluating student work in class and at the final exam	The final mark is defined on the basis of each finished assignment and its quality evaluation.							
2.11. Required literature (available in the library and via other media)					ability via er media			



		library				
	Heinich, R. et. al. 2001: <i>Instructional Media and Technologies for Learning</i> , Prentice Hall. p. 432.	5	Yes			
	Alessi, S. M, Trollip S. R., 2000: <i>Multimedia for Learning: Methods and Development</i> , Allyn & Bacon, p.580. 3 edition.	5	Yes			
	http://atlas.geog.pmf.unizg.hr/e_skola/ (Geography e-school)		Yes			
		lines for Osmanna				
	Clark, R. C., Mayer, R. E., 2011: <i>e-Learning and the Science of Instruction: Proven Guidelines for Consumers and Designers of Multimedia Learning</i> , Pfeiffer; 3 edition, 528 pp.					
2.12. Optional literature (at the time of	Roblyer, M. D., 1999: Integrating Educational Technology into Teaching. Prentice Hall. 355 pp. 2 edition.					
submission of study programme proposal)	Gooden, A. R., 1996: Computers in the Classroom: How Teachers and Students Are Using Technology to Transform Learning. Jossey-Bass. 192 pp.					
	Morrison, G. R. et al. 1998: Integrating Computer Technology into the Classroom. Prentice Hall. 379 pp.					
	Journal - Teaching Geography.					
2.13. Quality assurance methods that	Procedures set forth in the Regulations book and the Reference manual on quality management at the University of Zagreb, and at the Faculty of Science:					
ensure the acquisition of exit	- student questionnaire at the University and Faculty level -auto evaluation of courses: modernisation and revision of aims and content of the course, the strategy of teaching and					
competences	learning; evaluation of learning outcome by the analysis of student success based on the Student office and our own records					
	-questionnaire after exit of the University: evaluation of Graduate Education Programme					
2.14. Other (as the proposer wishes to add)						



1. GENERAL INFORMATION					
1.1. Course teacher	Krešimir Pavlovski	1.6. Year of the study programme	1 <sup>st</sup> and 2 <sup>nd</sup>		
1.2. Name of the course	Introduction to Astronomy	1.7. Credits (ECTS)	3		
1.3. Associate teachers		1.8. Type of instruction (number of hours L + S + E + e-learning)	30+15+0+0 (2+1+0+0)		
1.4. Study programme (undergraduate, graduate, integrated)	Graduate University Study in GEOGRAPHY, Course: EDUCATION	1.9. Expected enrolment in the course	15		
1.5. Status of the course	Elective	1.10. Level of application of e-learning (level 1, 2, 3), percentage of online instruction (max. 20%)	1		
2. COUSE DESCRIPTION					
2.1. Course objectives	Basic knowledge in astronomy and compa	rative planetology.			
2.2. Course enrolment requirements and entry competences required for the course					
2.3. Learning outcomes at the level of the programme to which the course contributes	Professional knowledge, skills and abilities Knowledge and understanding: Basic knowledge of astronomy and planetology. Cognitive abilities and skills: Application of knowledge in identifying , defining and solving spatial problems of medium complexity . Displaying knowledge and understanding of essential facts, concepts, principles and theories of astronomy in teaching geography. Interpretation and discussion of relevant current phenomena and processes of astronomy and planetology. Transfer the contents of scientific astronomy in educational content, preparation and presentation of appropriate educational content. Assessment of student achievement in teaching in elementary and secondary schools, teaching and evaluation of the curriculum. The skills required for the evaluation, interpretation and synthesis of information and data. Self- teaching using various forms of teaching, teaching methods and teaching aids and instructional strategies. Practical skills and abilities: Orientation in space with the help of modern technology and skills needed for field work. Organization, implementation and evaluation of field work.				



	Selecting and applying skills in the teaching astronomy.	g of relevant teaching materials and aids fo	r teaching and learning teaching contents
2.4. Learning outcomes expected at the level of the course (4 to 10 learning outcomes)	<ul> <li>Explain the precession, nutation, aberration</li> <li>Describe the development of a calendar</li> <li>Describe the formation of the solar system</li> <li>Distinguish the characteristics of rocky and</li> <li>Distinguish the characteristics of small boostics</li> </ul>	ne Internet. <u>vancement and professional development.</u> on the celestial sphere, solar and stellar tim on and parallax n nd gaseous planets dies of the solar system	ne
2.5. Course content broken down in detail by weekly class schedule (syllabus)	<ul> <li>Explain the life of stars, galaxies and the of 1 Celestial coordinate systems</li> <li>2 Synodic and sideral time</li> <li>3 Preseccion, Nutation, abberation, paralla</li> <li>4 Calendar</li> <li>5 Solar system: origin</li> <li>6 Terrestrial group of planets</li> <li>7 Gasseous planets</li> <li>8 Planetary atmospheres</li> <li>9 Planetary interiors</li> <li>10 Dwarf planets and Small bodies</li> <li>11 Exoplanets</li> <li>12 The Sun and Stars</li> <li>13 Galaxy Milky Way</li> <li>14 Galaxies</li> <li>15 The Universe</li> </ul>	· · · · · · · · · · · · · · · · · · ·	e universe
2.6. Format of instruction:	X lectures	independent assignments	2.7. Comments:



	X seminars and workshops X exercises On line in entirety partial e-learning field work		<ul> <li>multimedia and the interned</li> <li>laboratory</li> <li>work with mentor</li> <li>(other)</li> </ul>	ət		
2.8. Student responsibilities	Regular attendance of lectures	s and semir	nars, written exam.			
2.9. Screening student work (name the proportion of ECTS credits for each	Class attendance Experimental work	0,3	Research Report		Practical training (other)	
activity so that the total number of ECTS	Essay		Seminar essay	0,7	(other)	
credits is equal to the ECTS value of the	Tests	-	Oral exam		(other)	
course )	Written exam	2	Project		(other)	
2.10. Grading and evaluating student work in class and at the final exam	Evaluated class attendance, active participation in seminars and exercises and accomplishments on the written exam.					en exam.
			Title		Number of copies in the library	Availability via other media
2.11. Required literature (available in the library and via other media)	Vujnović, V., 2009: Astronomija I, Školska knjiga, Zagreb.			10	Yes	
library and via other mediaj	Vujnović, V., 2010: Astronomija II, Školska knjiga, Zagreb.				10	Yes
2.12. Optional literature (at the time of submission of study programme proposal)						
2.13. Quality assurance methods that ensure the acquisition of exit competences	Procedures set forth in the Regulations book and the Reference manual on quality management at the University of Zagreb, and at the Faculty of Science: - student questionnaire at the University and Faculty level - self-evaluation of courses: modernisation and revision of aims and content of the course, the strategy of teaching and learning; evaluation of learning outcome by the analysis of student success based on the Student office and our own records					
2.14. Other (as the proposer wishes to add)						



1. GENERAL INFORMATION				
1.1. Course teacher	Dražen Kurtanjek	1.6. Year of the study programme	1 <sup>st</sup>	
1.2. Name of the course	Mineralogy and Petrology	1.7. Credits (ECTS)	3	
1.3. Associate teachers		1.8. Type of instruction (number of hours $L + S + E + e$ -learning)	30+0+15+0 (2+0+1+0)	
1.4. Study programme (undergraduate, graduate, integrated)	Graduate University Study in GEOGRAPHY, Course: EDUCATION	1.9. Expected enrolment in the course	15	
1.5. Status of the course	Elective	1.10. Level of application of e-learning (level 1, 2, 3), percentage of online instruction (max. 20%)	1	
2. COUSE DESCRIPTION	-			
2.1. Course objectives	Learn the basic concepts and principles of mineralogy and petrology. Obtaining information about origin, properties and use of minerals and rocks. Developing skills (on the field and in the laboratory) of determination of minerals and rocks. Developing critical evaluation of mineralogy and petrology and its role in science and overall education.			
2.2. Course enrolment requirements and entry competences required for the course				
2.3. Learning outcomes at the level of the programme to which the course contributes	<ul> <li>Knowledge and understanding of:</li> <li>Principal theories and teaching methodology of mineralogy and petrology</li> <li>Cognitive, practical and generic abilities and skills:</li> <li>Applying knowledge in determining, defining and solving spatial problems of medium-level complexity.</li> <li>Ability to demonstrate the knowledge and understanding of essential facts, principles and theories in mineralogy and petrology</li> <li>The ability to interpret and discuss actual geologic-related problems and processes.</li> <li>The ability to transfer scientific information into education process, preparation and appropriate presentation of education materials.</li> <li>Modern technology assisted spatial orientation and other skills needed in fieldwork class.</li> <li>Skills related to the preparation, performance and evaluation of fieldwork class.</li> <li>Recognition and utilization of information in the field of mineralogy and petrology.</li> <li>Conducting literature research and use databases and other information sources.</li> <li>Functioning effectively as an individual and as a team member.</li> <li>Autonomous continuous professional improvement needed in professional development.</li> </ul>			



2.4. Learning outcomes expected at the level of the course (4 to 10 learning outcomes)	Students should be capable to: explain and describe internal order in crystals as well as crystal morphology; define and determine chemical and physical properties of minerals (identify and systematize); distinguish the main rock types and varieties inside of each group and explain their origin.					
2.5. Course content broken down in detail by weekly class schedule (syllabus)	<ul> <li>Introduction (opening remarks, organization of teaching, course program); definition of mineral and mineralogy; history of mineralogy</li> <li>Crystallography – internal order in crystals, crystal lattice, Bravais lattices</li> <li>Atoms, ions, molecules as building elements of crystal lattice, bonding forces in crystals, crystallization</li> <li>Crystal structure; coordination number; coordination polyhedron; atomic and ionic size</li> <li>Crystal structure; coordination number; coordination polyhedron; atomic and ionic size</li> <li>Crystal structure; coordination number; coordination polyhedron; atomic and ionic size</li> <li>Crystal structure; coordination isomorphism, polimorphism); mineraloids</li> <li>Physical properties of minerals (composition, isomorphism, polimorphism); mineraloids</li> <li>Physical properties of minerals (hardness, tenacity, specific gravity, cleavage, fracture, color, luster, thermal, electrical and magnetic properties)</li> <li>Systematization of minerals</li> <li>Igneous rocks – introduction; Earths interior; origin and composition of magma; plate tectonics</li> <li>Texture and structure of igneous rocks; stages of crystallization of magma, composition, deposition, lithifaction)</li> <li>Texture and structure of sedimentary rocks; composition and classification of sedimentary rocks (clastic sediments, biogenic and organic sediments, chemical sediments, volcanoclastic sediments, residual sediments)</li> <li>Metamorphic rocks – introduction; factors controlling the metamorphic processes (pressure, temperature, chemically active fluids); types of metamorphism</li> <li>Composition and classification of metamorphic rocks; metamorphic facies</li> <li>Identification methods of minerals and rocks</li> </ul>					
2.6. Format of instruction:	x lectures seminars and workshops x exercises on line in entirety partial e-learning field work		x independent assignments multimedia and the internet laboratory work with mentor (other)		2.7. Comments:	
2.8. Student responsibilities	Regular attendance; mid-exan	ns, independ	dent assignments			
2.9. Screening student work (name the proportion of ECTS credits for each activity so that the total number of ECTS credits is equal to the ECTS value of the	Class attendance Experimental work Essay Tests	1	Research Report Seminar essay Oral exam	2	Practical training (other) (other) (other)	
course )	Written exam		Project		(other)	



2.10. Grading and evaluating student work in class and at the final exam	Mid-exams, final exam.					
2.11. Required literature (available in the	Title	Number of copies in the library	Availability via other media			
library and via other media)	Vrkljan, M., 2012: Uvod u mineralogiju i petrologiju, RGNF, Zagreb.	5	Yes			
	Thompson, G. R. & Turk, J., 2007: <i>Earth Science and the Environment</i> . Harcout Brace Co	l ollege Publishers, O	rlando.			
2.12. Optional literature (at the time of	Plummer, C. C., McGeary, D., Carlson, D. H., 2003: Physical Geology. McGgraw-Hill Higher Education, New York					
submission of study programme proposal)	Klein, C., 2002: <i>Mineral Science</i> . John Wiley & Sons, Inc., New York.					
	Tucker, M. E., 2008: Petrologija sedimenata. Uvod u postanak sedimentnih stijena. Azp grafis, Samobor.					
2.13. Quality assurance methods that ensure the acquisition of exit competences	<ul> <li>- university polls of students</li> <li>- self-evaluation of teaching: updating and revising the objectives and contents of the course and updating and revising of teaching and learning strategy</li> <li>- exit polls: evaluation of graduate study</li> <li>- interview with schools where students apply teaching methods</li> <li>- polls after first year of employment (monitoring of employments after graduation)</li> </ul>					
2.14. Other (as the proposer wishes to add)						



1. GENERAL INFORMATION					
1.1. Course teacher	Anita Filipčić	1.6. Year of the study programme	1 <sup>st</sup>		
1.2. Name of the course	Regional Climatology	1.7. Credits (ECTS)	3		
1.3. Associate teachers	Mladen Maradin	1.8. Type of instruction (number of hours L + S + E + e-learning)	30+15+0+0 (2+1+0+0)		
1.4. Study programme (undergraduate, graduate, integrated)	Graduate University Study in GEOGRAPHY, Course: EDUCATION	1.9. Expected enrolment in the course	15		
1.5. Status of the course	Elective	1.10. Level of application of e-learning (level 1, 2, 3), percentage of online instruction (max. 20%)	1		
2. COUSE DESCRIPTION					
2.1. Course objectives	The main learning objective is to study the causes and effects of climatic differences between different latitude, the climate characteristic of Croatia, as well as climate characteristic of the continents. Thus the students can reveal the consequences of climatic differences. It is important to take into consideration the processes responsible for the present climate and actual processes responsible for future climate.				
2.2. Course enrolment requirements and entry competences required for the course					
2.3. Learning outcomes at the level of the programme to which the course contributes	Knowing and understanding of:         -regional climatic features         -climate influence on other geographical elements         -regional geography of Europe and world regional geography.         Cognitive, practical and generic abilities and skills         Applying knowledge in determining, defining and solving spatial problems of medium-level complexity.         Performing of knowledge and understanding of crucial facts, terms, principles and theories related to regional climatology.         Explanation and discussing of geographic climatological features and processes relevant related to continents.         Implementation of scientific content considered regional climatology into the educational content, preparing and appropriate presentation of educational content.         Skills needed for evaluation, explanation and synthesis of information's and climatic data.         Skills needed for performing of climatology field work.         Organization, realization and evaluation of the field work at the nearest meteorological station.         Recognition and use of geographic information's.				



		Searching of references and data related to regional climatology. Functioning effectively as an individual and as a team member.						
				al developm	pent			
2.4. Learning outcomes expected at the level of the course (4 to 10 learning outcomes)	Knowing, understanding and ir Knowing, understanding and ir Knowing, understanding and ir Knowing, understanding and ir Knowing, understanding and ir	Autonomous continuous professional improvement needed in professional development. Knowing, understanding and independent explanation the causes of regional climatic features. Knowing, understanding and independent explanation of geographical consequences of climatic features. Knowing, understanding and independent explanation of climatic features of each continent. Knowing, understanding and independent explanation climatic features in the low, middle and high latitude. Knowing, understanding and independent explanation climatic characteristic of Croatia Knowing, understanding and independent explanation of recent climatic change.						
2.5. Course content broken down in detail by weekly class schedule (syllabus)	Knowing, understanding and independent explanation of recent climatic change.         1. The regional climate: microclimate, local climate, mesoclimate, macroclimate.         2. The empiric and genetic classifications. Koepopen's and Thornthwait's classification.         3. Tropical climates         4. Deforestation and desertification         5. The mid-latitude climates         6. Polar climates         7. The climates of the continents. The climate of Europe         8. The climate of Asia         9. The climate of North America         10. The climate of South America         11. The climate of Africa         12. The climate of Australia         13. The climate of Croatia         14. The global influences and the local changes         15. The recent climate change							
2.6. Format of instruction:	X lectures X seminars and workshops exercises on line in entirety partial e-learning field work	<ul> <li>independent assignments</li> <li>X multimedia and the interne</li> <li>laboratory</li> <li>work with mentor</li> <li>(other)</li> </ul>	t	2.7. Comments:				
2.8. Student responsibilities	Class and presentations attend	Class and presentations attendance, writing and presentation of a seminar paper						
2.9. Screening student work (name the	Class attendance	0.25	Research		Practical training			
proportion of ECTS credits for each	Experimental work		Report		(other)			
activity so that the total number of ECTS	Essay		Seminar essay	0.50	(other)			



credits is equal to the ECTS value of the	Tests		Oral exam		(other)		
course )	Written exam	2.25	Project		(other)		
2.10. Grading and evaluating student work in class and at the final exam	Attendance and active contribution	ution to clas	ss, seminar writing and pre	sentation, written exa	m.		
2.11. Required literature (available in the library and via other media)	Title			Number of copies in the library	Availability via other media		
	Hidore, J. J. et al, 2010: <i>Clima</i> Jersey.	5	Yes				
	Rohli R. V., Vega, A. J., 2012:	5	Yes				
2.12. Optional literature (at the time of	Bridgman, H. A., Oliver, J. E., 2006: <i>The Global Climate System.Patterns, Processes, and Teleconnections</i> . Cambridge University Press, Cambridge.						
submission of study programme	Filipčić, A. 1996: Klimatologija u nastavi geografije. Hrvatski zemljopis i Nakladnička kuća "Dr. Feletar", Zagreb.						
proposal)	The articles from the relevant publications.						
2.13. Quality assurance methods that ensure the acquisition of exit competences	In accordance with the Rule book and Manual of quality management at the University of Zagreb and the Faculty Science.					culty Science.	
2.14. Other (as the proposer wishes to add)							



1. GENERAL INFORMATION					
1.1. Course teacher	Borna Fuerst-Bjeliš	1.6. Year of the study programme	1 <sup>st</sup>		
1.2. Name of the course	Mediterranean	1.7. Credits (ECTS)	3		
1.3. Associate teachers	Marin Cvitanović	1.8. Type of instruction (number of hours L + S + E + e-learning)	30+15+0+0 (2+1+0+0)		
1.4. Study programme (undergraduate, graduate, integrated)	Graduate University Study in GEOGRAPHY, Course: EDUCATION	1.9. Expected enrolment in the course	15		
1.5. Status of the course	Elective	1.10. Level of application of e-learning (level 1, 2, 3), percentage of online instruction (max. 20%)	1		
2. COUSE DESCRIPTION					
2.1. Course objectives	Acquiring fundamental knowledge of the concept, significance and space of the Mediterranean as a region /place. Discussing the identity elements. Understanding of the Mediterranean as a link of continents and cultures. Acquiring fundamental knowledge of the environment, processes of degradation and natural and environmental risks; elements of cultural heritage. Developing particular cognitive, practical and generic abilities and skills: applying knowledge in determining, defining and solving spatial problems of medium-level complexity, skills needed for evaluation, interpretation and synthesis of relevant information, skills needed for presenting scientific contents and stances in written and oral form.				
2.2. Course enrolment requirements and entry competences required for the course	-				
2.3. Learning outcomes at the level of the programme to which the course contributes	causal relations of dominant degradation p environment interactions in Mediterranean <b>Cognitive and practical abilities and ski</b> Applying knowledge in determining, definin Ability to demonstrate the knowledge and regional uniqueness and global image of t Demonstrating and discussing the causal the outcomes of millennial man-environme	ng and solving spatial problems of medium-leve understanding of essential facts, and contempo he modern world. relations of dominant degradation processes an ent interactions in Mediterranean on Mediterranean into education process, prep	as the outcomes of millennial man- of the Mediterranean. el complexity. orary processes of the Mediterranean, nd formation of cultural landscapes as		



2.4. Learning outcomes expected at the level of the course (4 to 10 learning outcomes)	Recognition and utilization of geographic Conducting literature research and use of Functioning effectively as an individual a Autonomous continuous professional im Understanding of the uniqueness of the conditions of environment and life rhythm Knowing and understanding the uniquent Knowing and understanding the causal r the outcomes of millennial man-environm	databases and other information sources of and as a team member. <u>provement needed in professional develo</u> Mediterranean as a consequence of linkir ns'. less of the environment. relations of dominant degradation process nent interactions in Mediterranean.	on regional geography. pment. ng the different cultures in the unifying ses and formation of cultural landscapes as
	Recognition of the cultural landscape (ar 1. Concept of the Mediterranean. Signific		for the economy and development (tourism).
2.5. Course content broken down in detail by weekly class schedule (syllabus)	<ol> <li>Unity and fragmentation.</li> <li>Inner divisions and conceptualization.</li> <li>European and African-Asian links</li> <li>Adriatic in the Mediterranean.</li> <li>Geopolitical themes of the Mediterrane</li> <li>Geological evolution of the Mediterrane</li> <li>Earthquakes, volcanism</li> <li>Mediterranean climate</li> <li>Mediterranean vegetation</li> <li>Mediterranean vegetation of Croatia</li> <li>Degradation, desertification and risks</li> <li>Mediterranean and Adriatic seas</li> <li>Adriatic hydrological system. Islands</li> <li>Cultural landscapes and urban herita</li> </ol>	Regional divisions. Eumediterranean unit ean lean.	ty.
2.6. Format of instruction:	X lectures X seminars and workshops exercises on line in entirety partial e-learning field work	X independent assignments X multimedia and the internet laboratory work with mentor (other)	2.7. Comments:
2.8. Student responsibilities	Working and completion of project /assig written exam.	nment; working and discussing the selec	ted texts/articles; completion of tests and



2.9. Screening student work (name the	Class attendance		Research	Pr	ractical training		
proportion of ECTS credits for each	Experimental work		Report		(other)		
activity so that the total number of ECTS	Essay		Seminar essay		(other)		
credits is equal to the ECTS value of the	Tests	1	Oral exam		(other)		
course )	Written exam	1	Project	1	(other)		
2.10. Grading and evaluating student work in class and at the final exam	Final evaluation is the result of	f: two tests	completed; completed pro	pject and final written e	exam.		
			Title		Number of copies in the library	Availability via other media	
	Conti, S., Segre, A., (eds.),199 Italiana, CNR, 359.	98: Mediter	ranean Geographies, Soc	ieta Geografica	5	Yes	
2.11. Required literature (available in the library and via other media)	Hughes, J. D., 2005: <i>The Mea</i> Barbara, Denver, Oxford, 333.	5	Yes				
	King, R., De Mas, P., Mansvel Development in the Mediterral	5	Yes				
	Matić, S. (ur.), 2011: <i>Šume hr</i> Zagreb, 740.	10	Yes				
	Woodward, J. (ed.), 2009: <i>The Physical Geography of the Mediterranean</i> , Oxford Regional Environments, Oxford University Press, 663.						
2.12. Optional literature (at the time of submission of study programme proposal)	Mazzoleni, S., di Pasquale, G., Mulligan, M., di Martino, P., Rego, F., (eds.), 2005: <i>Recent Dynamics of the Mediterranean Vegetation and Landscape</i> , Wiley, 306.						
	Grove, A. T., Rackham, O. (eds.), 2001: <i>The Nature of Mediterranean Europe, An Ecological History</i> , Yale University Press, New Haven, London, 384.						
2.13. Quality assurance methods that ensure the acquisition of exit competences	In accordance with the Rule Book and the Manual of quality management of the University of Zagreb and the Faculty of Science.					Faculty of	
2.14. Other (as the proposer wishes to add)	-						



1. GENERAL INFORMATION				
1.1. Course teacher	Dražen Njegač	1.6. Year of the study programme	1 <sup>st</sup>	
1.2. Name of the course	Urban systems of the world	1.7. Credits (ECTS)	3	
1.3. Associate teachers	-	1.8. Type of instruction (number of hours L + S + E + e-learning)	30+15+0+0 (2+1+0+0)	
1.4. Study programme (undergraduate, graduate, integrated)	Graduate University Study in GEOGRAPHY, Course: EDUCATION	1.9. Expected enrolment in the course	15	
1.5. Status of the course	Elective	1.10. Level of application of e-learning (level 1, 2, 3), percentage of online instruction (max. 20%)	1	
2. COUSE DESCRIPTION				
2.1. Course objectives	know the methods for the analysis and the specifics of the urban systems as well as the under influence of the European integration	urban systems of the world, their differences and characteristics of the world's urban systems, the ne cultural-genetic characteristics of the cities, the n and the global urban system. They have to be nods for analyzing spatial, hierarchical and temp	ne development phases and regional the development of the urban systems e able to apply the theoretic models	
2.2. Course enrolment requirements and entry competences required for the course	-			
2.3. Learning outcomes at the level of the programme to which the course contributes	Professional knowledge, abilities and skills:         Knowledge and understanding of:         Urban systems, their structural and functional characteristics.         Causality relations between the elements and factors of natural environment and society.         Applying of methodology in geography and current investigations in its field.         Cognitive abilities and skills:         Applying knowledge in determining, defining and solving spatial problems of medium-level complexity.         The ability to interpret and discuss relevant and actual urban-geographic problems and processes.         The skills needed for evaluation, interpretation and synthesis of relevant information.         The ability to transfer scientific information into education process, preparation and appropriate presentation of education materials.         Practical abilities and skills:         Skills needed in fieldwork class.         Evaluation and utilization of written historical sources.			



	Recognition and utilization of geographic information. <b>Generic abilities and skills:</b> Problem solving, relating to qualitative and quantitative urban-geographic information. Conducting literature research and use databases and other sources of information. Autonomous continuous professional improvement needed in professional development. Skills related to the communication process in education.			
2.4. Learning outcomes expected at the level of the course (4 to 10 learning outcomes)	<ul> <li>-to define the notion and explain the characteristics of the urban systems of the world</li> <li>-to apply the methods for the analysis of the urban systems</li> <li>-to identify the phases of the urban systems development on the local, national and global levels</li> <li>-to explain and compare regional specifics of the development of the urban systems and the cultural-genetic characteristics of the cities</li> <li>-to transfer scientific information about urban systems into education process</li> </ul>			
2.5. Course content broken down in detail by weekly class schedule (syllabus)	<ul> <li>-to transfer scientific information about urban systems into education process</li> <li>1. Notion and characteristics of the urban systems.</li> <li>2. Methods for the analysis of the urban systems.</li> <li>3. Phases of the urban systems development.</li> <li>4. Regional specifics of the development of the urban systems.</li> <li>5. Cultural-genetic characteristics of the cities.</li> <li>6. Development of the urban systems of Europe Part 1.</li> <li>7. Development of the urban systems of Europe Part 2.</li> <li>8. Development of the urban systems of Orient.</li> <li>9. Development of the urban systems of Africa.</li> <li>10. Development of the urban systems of Asia.</li> <li>11. Development of the urban systems of Angloamerica and Australia.</li> <li>13. Development of the urban systems of Croatia.</li> <li>14. Urban system and European integration.</li> </ul>			
2.6. Format of instruction:	x lectures x seminars and workshops exercises on line in entirety partial e-learning field work	<ul> <li>independent assignments</li> <li>multimedia and the internet</li> <li>laboratory</li> <li>x work with mentor</li> <li>(other)</li> </ul>	2.7. Comments:	
2.8. Student responsibilities	Regular class attendance, oral presentation of written essay.			



2.9. Screening student work (name the	Class attendance	0,5	Research		Practical training	
proportion of ECTS credits for each	Experimental work		Report		(other)	
activity so that the total number of ECTS	Essay		Seminar essay	0,5	(other)	
credits is equal to the ECTS value of the	Tests		Oral exam	1	(other)	
course )	Written exam	1	Project		(other)	
2.10. Grading and evaluating student work in class and at the final exam	The final grade is based on th	e written ex	am, oral exam and writter	n essay. Each com	ponent has to be evaluated	ated positively.
	Title Number of copies in the library					
2.11. Required literature (available in the library and via other media)	Vresk, M., 2002: <i>Razvoj urba</i> prerađeno izdanje, Školska kr	10	Yes			
	Brunn, S. D., Hays-Mitchell, N Regional Urban Development	3	Yes			
2.12 Optional literature (at the time of	Pacione, M., 2001: Urban Ge	ography – a	a global perspective, Routle	edge.		
2.12. Optional literature (at the time of submission of study programme	Taylor, P. J., 2004: World City	/ Network –	a global urban analysis, L	ondon.		
proposal)	Brenner, N., Keil, R. (ed.), 200					
2.13. Quality assurance methods that ensure the acquisition of exit competences	In accordance with the Rule book and Manual of quality management at the University of Zagreb and the Faculty of Science.					culty of Science.
2.14. Other (as the proposer wishes to add)						

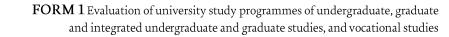


1. GENERAL INFORMATION						
1.1. Course teacher	Laura Šakaja	1.6. Year of the study programme	1 <sup>st</sup>			
1.2. Name of the course	Geography of Russia	1.7. Credits (ECTS)	3			
1.3. Associate teachers		1.8. Type of instruction (number of hours $L + S + E + e$ -learning)	30+15+0+0 (2+1+0+0)			
1.4. Study programme (undergraduate, graduate, integrated)	Graduate University Study in GEOGRAPHY, Course: EDUCATION	1.9. Expected enrolment in the course	15			
1.5. Status of the course	Elective	1.10. Level of application of e- learning (level 1, 2, 3), percentage of online instruction (max. 20%)	1			
2. COUSE DESCRIPTION						
2.1. Course objectives	transition process and the new geopo		al processes in Russia. Understanding the post-socialist era. Seminar essay will contribute to the ability to conduct process and to map geographic data.			
2.2. Course enrolment requirements and entry competences required for the course						
2.3. Learning outcomes at the level of the programme to which the course contributes	brogramme to which Systems and models in economic geography, their structure, dynamics and development factors on various spatial levels.					



	Applying appropriate map	s and cart	ographic methods and	techniques in	analysis and in the presenta	tion of the research results.	
	Knowing, understanding a	and explair	ning the factors that def	termined the h	istorical and geographical de	evelopment of the Russian state	
	Knowing and understanding the new trends in the development of Russia in post-socialist period						
2.4. Learning outcomes expected	Ability to explain the cultu	ral diversit	y of the Russian Feder	ation			
at the level of the course (4 to 10	Ability to allocate and inte	rpret RF fo	oreign policy guidelines	i			
learning outcomes)	Ability to evaluate the role	of Russia	n Federation in the glo	bal geopolitica	al order and the global econo	my	
	Knowing and understandi	ng the pro	ocesses of formation of	economic reg	ions of the Russian Federati	on	
	Ability to explain regional	difference	s in Russian federation				
	1. Territory and political be	orders of F	Russian federation				
	2 -3. Natural regions and	their facto	rs				
	4. History of colonization a	and territo	rial expansion				
	5. Ethnic and religious me	osaic of R	ussia. Population struct	ture			
2.5. Course content broken down	6. Population distribution	and intern	al migration				
in detail by weekly class	7. Post-socialist transitior	n and the F	Russian economy. Dev	elopmental res	sources.		
schedule (syllabus)	8-9. Russian economy in	the post-in	dustrial environment: in	ndustry, agricu	ulture, transport.		
	10. Urbanization process	and cities.					
	11. Economic regions and the administrative-territorial structure of the Russian Federation						
	12-14. Regional overview of the Russian Federation						
	15. Problems and prospec	cts in Russ	sian foreign policy and	international re	elations		
	X lectures	_	X independent assign	nments	2.7. Comments:		
	X seminars and workshop	)S	X multimedia and the				
2.6. Format of instruction:	on line in entirety		laboratory	work with mentor			
	partial e-learning		=				
	field work		(other)				
2.8. Student responsibilities	Attendance to class, com	pleted sem	ninar essey.		÷		
2.9. Screening student work	Class attendance	0,5	Research		Practical training		
(name the proportion of ECTS	Experimental work		Report		(other)		
credits for each activity so that the total number of ECTS credits	Essay		Seminar essay	0,5	(other)		
is equal to the ECTS value of the	Tests	0,5	Oral exam	1	(other)		
course )	Written exam	0,5	Project		(other)		
2.10. Grading and evaluating student work in class and at the	Class attendance (lecture	s and sem	inars), quality of semin	ar essay, pres	sentation of seminar essay, w	ritten and oral exams.	





final exam					
	Title	Number of copies in the library	Availability via other media		
2.11. Required literature (available in the library and via	Blinnikov, M. S., 2011: A Geography of Russia and its Neighbors, The Guilford press, New York.	5	Yes		
other media)	De Blij, H. J., Muller, P.O., 2005: <i>Concepts and Regins in Geography</i> , John Wiley & Sons, Inc, Chapter 2. Russia.	5	Yes		
	Kort, M. G., 2004: <i>Russia,</i> Infobase Publishing.				
2.12. Optional literature (at the time of submission of study	<ul> <li>Trenin, D., 2002: The End of Eurasia: Russia on the Border Between Geopolitics and Globalization, Carnegie Endowment for International Peace.</li> <li>Berglöf, E., Kunov, A., Shvets, J., Yudaeva, K., 2003: The New Political Economy of Russia. Cambridge: The MIT Press.</li> </ul>				
programme proposal)					
2.13. Quality assurance methods that ensure the acquisition of exit competences	In accordance with the Rule book and Manual of quality management at the University of Zagreb and the Faculty of Science.				
2.14. Other (as the proposer wishes to add)					



1. GENERAL INFORMATION					
1.1. Course teacher	Zoran Stiperski	1.6. Year of the study programme	1 <sup>st</sup>		
1.2. Name of the course	Geography of Asia	1.7. Credits (ECTS)	3		
1.3. Associate teachers		1.8. Type of instruction (number of hours L + S + E + e-learning)	30+15+0+0 (2+1+0+0)		
1.4. Study programme (undergraduate, graduate, integrated)	Graduate University Study in GEOGRAPHY, Course: EDUCATION	1.9. Expected enrolment in the course	15		
1.5. Status of the course	Elective	1.10. Level of application of e-learning (level 1, 2, 3), percentage of online instruction (max. 20%)	1		
2. COUSE DESCRIPTION					
2.1. Course objectives		rocesses in Asia. Enrolling with diversity in Asia evelopment of competences for independent res			
2.2. Course enrolment requirements and entry competences required for the course					
2.3. Learning outcomes at the level of the programme to which the course contributes	Knowledge representation and understance Asia. Interpretation and discussion of relevant ge continent Transfer of scientific content into education educational content. Skills necessary to evaluate, interpret and	d understanding of: ms, processes and diversity in Asia raphy of the world trical and generic abilities and skills: knowledge in determining, identifying and solving problems of medium spatial complexity. bresentation and understanding of essential facts, concepts, principles and theories of regional geography of and discussion of relevant geographic phenomena and processes in some Asian countries and also in the entific content into educational content regarding geography of Asia, preparation and presentation of appropriate ntent. Ty to evaluate, interpret and synthesize information and data from regional geography. Id usage of geographic information on Asia and certain countries. ature regarding geography of Asia. y, independently and in a team.			

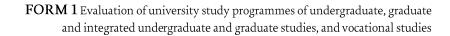


	-explore the development of th					
2.4. Learning outcomes our seted at the	-compare the relation between					
2.4. Learning outcomes expected at the level of the course (4 to 10 learning	-explore the characteristics of economic development of Asia					
outcomes)	-explore geographic features of Asian regions					
outcomesy	-compare the different colonial	experience	es in Asia			
	-investigate the problem areas	of Asia				
	1 Natural geographic characte	ristics of As	ia: relief, climate, vegetation			
	2 Natural risks, environmental	threats, nat	tural resources			
	3 Population, migration, langua	ages, religio	ons of Asia			
	4 The issue of cities and urbar					
	5 Historical Overview of Asia					
	6 Core and periphery in Asia					
	7 Civilization, cultural circles a	nd spatial ic	dentities in Asia			
2.5. Course content broken down in detail by weekly class schedule (syllabus)	8 Differences in economic development in Asia					
	9 The main geographical features of the Asian region					
	10 Southwest Asia: regional division, natural features, the impact of oil on the local society					
	11 South Asia: regional division, colonial transformation of India, Hindu-Muslim friend					
	12 Southeast Asia: regional division, the colonial sphere, multicultural state, side impact					
	13 East Asia: regional division					
	14 The political geography of E					
	15 The political geography of I					d North Korea
	position of Mongolia				apan, the issue of Talwart a	
	Rectures					
	Seminars and workshops		🔲 independent assignments		2.7. Comments:	
	exercises		multimedia and the internet			
2.6. Format of instruction:	on line in entirety					
	partial e-learning		work with mentor (other)			
	ield work					
2.8. Student responsibilities	Attending classes and seminars regularly. Written seminar based on individually collected and analyzed literature.					
2.9. Screening student work (name the	Class attendance	0,5	Research		Practical training	
proportion of ECTS credits for each	Experimental work		Report		(other)	
activity so that the total number of ECTS	Essay		Seminar essay	0,5	(other)	
credits is equal to the ECTS value of the	Tests		Oral exam	1	(other)	



course )	Written exam	1	Project		(other)		
2.10. Grading and evaluating student work in class and at the final exam	-	ne final grade is determined on the basis of the seminar evaluation, colloquium results, written and oral exams. All elements of valuation except colloquium must be positive.					
			Title		Number of copies in the library	Availability via other media	
2.11. Required literature (available in the	Stiperski, Z., 2014: <i>Geography</i> Geography, Faculty of Science		ernal course materials, Depar	tment of	10	Yes	
library and via other media)	Barbara A. Weightman, 2002: Southeast Asia, John Wiley an	-	nd Tigers: geography of South	, East and	5	Yes	
2.12. Optional literature (at the time of submission of study programme proposal)	Huang, Y., Bocchi, A. M., 2008	3: Reshapin	g Economic geography in Eas	<i>st Asia</i> , World Ban	k Publication.		
2.13. Quality assurance methods that ensure the acquisition of exit competences	The procedures listed in the Ri Science: - University and college studer - Self-evaluation of teaching: u evaluation of learning outcome Administration Office - Exit polls: evaluation of gradu - Interview with mentors in sch - Telephone and mail surveys profession)	nt survey pdating and s by analyz late study ool where s	d revising the aims and subjecting students performance bas ing students performance bas	ts of course; upda sed on the persona cal practice	ating teaching and le al data and data of t	earning strategies; he Student	
2.14. Other (as the proposer wishes to add)							





1. GENERAL INFORMATION				
1.1. Course teacher	Zoran Stiperski	1.6. Year of the study programme	1 <sup>st</sup>	
1.2. Name of the course	Introduction to Japanese Studies	1.7. Credits (ECTS)	3	
1.3. Associate teachers		1.8. Type of instruction (number of hours $L + S + E + e$ -learning)	30+15+0+0 (2+1+0+0)	
1.4. Study programme (undergraduate, graduate, integrated)	Graduate University Study in GEOGRAPHY, Course: EDUCATION	1.9. Expected enrolment in the course	15	
1.5. Status of the course	Elective	1.10. Level of application of e-learning (level 1, 2, 3), percentage of online instruction (max. 20%)	1	
2. COUSE DESCRIPTION				
2.1. Course objectives	Understanding of important geographical and social processes in Japan, the third largest economy in the world. Another goal is to understand the mentality of the Japanese population and the impact that it has on economic development. This causally relation (the effect of mentality of the population on economic development) is an example that can be applied to other countries. Development of professional competences in geography science, the development of competences for independent research and teaching.			
2.2. Course enrolment requirements and entry competences required for the course				
2.3. Learning outcomes at the level of the programme to which the course contributes	e programme to which the Application of knowledge in determining, identifying and solving problems of medium spatial complexity.			



	Recognition and usage of geographic information regarding Japan Searching literature regarding geography of Japan. Work effectively, independently and in a team. Independent work required for professional development.				
2.4. Learning outcomes expected at the level of the course (4 to 10 learning outcomes)	<ul> <li>-exploring causes of forming mentality of Japanese population in the context of natural environment, geography, historical heritage, social structure and current events</li> <li>-understand the impact of mentality of the population on economic development on the example of Japan</li> <li>-explore the connection between poor natural bases and high economic development</li> <li>-understand the political system of Japan</li> <li>-explore the role of Kaizen management in the economic success of Japan</li> <li>-explore the position of Japan in globalized world</li> </ul>				
2.5. Course content broken down in detail by weekly class schedule (syllabus)	<ul> <li>1 Economic potential of Japan</li> <li>2 Social Development Index of Japan</li> <li>3 The influence of APEC Organization (Asia-Pacific economic cooperation) on Japan</li> <li>4 The influence of the natural environment and geography position on the economic development of Japan</li> <li>5 Natural resources of Japan and dependence on import</li> <li>6 Japan's natural disaster and social adjustment</li> <li>7 The impact of historical heritage in shaping the mentality of Japanese population</li> <li>8 Historical stages of the Japan, since isolation of Japan, the Meiji Restoration and imperialism to the post-war period</li> <li>9 Impact of the Japanese community in the economic system</li> <li>10 The influence of Japanese religions in shaping the mentality of the population</li> <li>11 Japanese political system: emperor, governments, political parties</li> <li>12 Japanese economic system: development stages</li> <li>13 Basics of Kaizen management - an example of understanding the secrets of Japan's economic success and the mentality of the population</li> <li>14 Japan's Foreign Policy: neutrality against the alliance with the U.S., trade and economic dependence</li> <li>15 Recent trends in Japan: economic stagnation, participation in the new world order in the 21st century</li> </ul>				
2.6. Format of instruction:	☑ lectures       ☐ independent assignments       2.7. Comments:         ☑ seminars and workshops       ☐ multimedia and the internet       ☐ laboratory         ☐ on line in entirety       ☐ work with mentor       ☐ (other)         ☐ field work       (other)       2.7. Comments:				
2.8. Student responsibilities	Attending classes and seminars regularly. Written seminar based on individually collected and analyzed literature.				



2.9. Screening student work (name	Class attendance	0,5	Research	P	ractical training			
the proportion of ECTS credits for	Experimental work		Report		(other)			
each activity so that the total number	Essay		Seminar essay	0,5	(other)			
of ECTS credits is equal to the	Tests		Oral exam	1	(other)			
ECTS value of the course )	Written exam	1	Project		(other)			
2.10. Grading and evaluating student work in class and at the final exam	The final grade is determine elements of evaluation exc			ation, colloquium re	esults, written and	oral exams. All		
			Title		Number of copies in the library	Availability via other media		
2.11. Required literature (available in	Stiperski, Z., 2014: Introdu Department of Geography	•		ourse materials,	10	Yes		
the library and via other media)	Stiperski, Z., Yamamoto, Y uspio ekonomski razviti – I Zagrebačke škole ekonom	10	Yes					
	Calichman, R., 2005: Contemporary Japanese Thought, Columbia University Press.							
2.12. Optional literature (at the time				-				
of submission of study programme	Karan, P. P., Kristin Stapleton (ed.), 2007: <i>The Japanese City</i> , The University Press of Kentucky.							
proposal)	Devide, V., 2007: <i>Japan</i> , Školska knjiga; Zagreb.							
2.13. Quality assurance methods that ensure the acquisition of exit competences	<ul> <li>The procedures listed in the Rule Book and the Manual of Quality Management at the University of Zagreb and the Faculty of Science:</li> <li>University and college student survey</li> <li>Self-evaluation of teaching: updating and revising the aims and subjects of course; updating teaching and learning strategies; evaluation of learning outcomes by analyzing students performance based on the personal data and data the Student Administration Office</li> <li>Exit polls: evaluation of graduate study</li> <li>Interview with mentors in school where students perform their methodical practice</li> </ul>					ng and learning		
2.14. Other (as the proposer wishes to add)								



1. GENERAL INFORMATION					
1.1. Course teacher	Ružica Vuk	1.6. Year of the study programme	1 <sup>st</sup>		
1.2. Name of the course	Geography of Africa	1.7. Credits (ECTS)	3		
1.3. Associate teachers	-	1.8. Type of instruction (number of hours L + S + E + e-learning)	30+15+0+0 (2+1+0+0)		
1.4. Study programme (undergraduate, graduate, integrated)	Graduate University Study in GEOGRAPHY, Course: EDUCATION	1.9. Expected enrolment in the course	15		
1.5. Status of the course	Elective	1.10. Level of application of e-learning (level 1, 2, 3), percentage of online instruction (max. 20%)	1		
2. COUSE DESCRIPTION					
2.1. Course objectives	and interpret contemporary natural geogra	red in the basic/fundamental geographic courses aphical features and social development of the c ations and problems of the continent, the position nic relations.	continent, the impact of historical-		
2.2. Course enrolment requirements and entry competences required for the course	-				
2.3. Learning outcomes at the level of the programme to which the course contributes	development of cognitive, practical and ge work and acquiring the vocation of Master <b>Professional knowledge, abilities and s</b> <i>Knowledge and understanding of:</i> Geographic terminology, definitions and th Methodology application in geography and Elements and factors in physical geograph The role of population in processes and fu Urban and rural spatial systems, their inte Systems and models in economic geograph Factors of development and characteristic impacts of relationship of transport and ot	skills d current investigations in its field. hy and their interrelationship in geosystems at th inctional spatial organization in Africa. rrelationship and structural and functional chara phy, their structure, dynamics and development as of transportation modes, transportation netwo	mpetences for independent research ne continental level. cteristics. factors at the continental level. rks, dynamics of transportation flows,		



	Causality relations between the elements and factors of natural environment and society in different countries and regions of Africa.
	<b>Cognitive abilities and skills</b> : Applying knowledge in determining, defining and solving spatial problems of medium-level complexity in Africa. The ability to interpret and discuss relevant and actual geographic problems and processes in Africa. The skills needed for evaluation, interpretation and synthesis of relevant information. The skills needed for presenting scientific contents and stances in written and oral form.
	<b>Practical abilities and skills</b> : Applying appropriate statistic and graphic methods and techniques in analysis and in the presentation of the research results. Applying appropriate maps and cartographic methods and techniques in analysis and in the presentation of the research results.
	Generic abilities and skills: Problem solving, relating to qualitative and quantitative geographic information. Conducting literature research and use databases and other sources of information. Information-technology skills: word-processing and spreadsheet usage, data logging and storage, subject-related use of the Internet. Functioning effectively as an individual and as a team member. Continuous professional development.
2.4. Learning outcomes expected at the	After completing this course and passing the exam, students will (be able to): - know and understand the geographic location and the position of Africa, elements and factors in physical geography and their interrelationship in geosystems at the continent level, and at the level of various regions and countries of Africa - interpret the causes and consequences of population distribution, settlement characteristics and economic activities in Africa - distinguish urban and rural spatial systems, their structural and functional features - explain systems and models in economic geography, their structure, dynamics and development factors at the continental level
level of the course (4 to 10 learning outcomes)	<ul> <li>explain the particularities of regional and national economies</li> <li>know, understand and independently interpret geographical aspect of socio-cultural processes in Africa, historical-geographical development and contemporary geographical features of Africa</li> <li>analyze processes in political geography, with emphasis on globalisation and integration processes at the continental and regional level</li> </ul>
	- interpret causality relations between the elements and factors of natural environment and society in different countries and regions of Africa



	- apply cognitive, practical and	- apply cognitive, practical and generic abilities and skills in the analysis and presentation of research results					
	1 Geographical features of the	continent					
	2 Natural-geographic features as a factor of the colonization and settlement, and economic exploitation of the continent						
	3 Historical-geographical development of Africa						
	4 Contemporary geographical	problems a	nd processes in Africa				
	5 Processes of colonization	-	-				
	6 Decolonization of Africa						
2.5. Course content broken down in	7 Population of Africa						
detail by weekly class schedule	8 Economy of Africa 9 Northeast Africa 10 Northwest Africa						
(syllabus)							
	11 West Africa						
	12 East Africa						
	13 Equatorial Africa						
	14 South Africa						
	15 The Republic of South Afric	a					
	X lectures		X independent assignments		2.7. Comments:		
	X seminars and workshops ☐ exercises						
2.6. Format of instruction:			☐ laboratory	01			
	on line in entirety		work with mentor				
	partial e-learning		(other)				
	field work						
2.8. Student responsibilities	Regular attendance to courses			h oral presen			
2.9. Screening student work (name the	Class attendance	0,3	Research		Practical training		
proportion of ECTS credits for each	Experimental work		Report		(other)		
activity so that the total number of ECTS	Essay		Seminar essay	0,3	(other)		
credits is equal to the ECTS value of the	Tests	0,9	Oral exam	0,6	(other)		
course )	Written exam	0,9	Project		(other)		
2.10. Grading and evaluating student	Regular class attendance, act						
work in class and at the final exam	elements and criteria are being evaluated. The grade on the final exam is defined according to students' achievements in class,						
	seminar paper, two midterm e	xams (or on	the written test), and the oral	exam.			
2.11. Required literature (available in the			Title		Number of	Ava	ilability via



library and via other media)		copies in the library	other media			
	Vuk, R., 2014: <i>Geography of Africa</i> , Internal course materials, Department of Geography, Faculty of Science, Zagreb.	10	CD-ROM			
	de Blij, H. J., Muller, P. O., 2011: <i>Geography - Realms, Regions and Concepts</i> , John Wiley&Sons, 15th Edition.	5	Yes			
	Crkvenčić, I., 1990: Geografija Afrike, Školska knjiga, Zagreb.	10	Yes			
	Vintar Mally, K., 2012: Geografija Podsaharske Afrike, Univerza v Ljubljani, Filozofska fakulteta.	5	Yes			
	Bradshow, M., Dymond, J., White, G., Chacko, E., 2007: World Regional Geography, McC	Graw Hill, New York				
	Mahajan, V., 2010: <i>Afrika u usponu</i> , Mate d.o.o., Zagreb.					
2.12. Optional literature (at the time of	Stock, R., 2004: Africa South of the Sahara, Guilford.					
submission of study programme	Calvocoressi, P., 2003: Svjetska politika nakon 1945., Nakladni zavod Globus, Zagreb.					
proposal)	Natek, K., Natek, M., 2003: <i>Države svijeta 2000</i> , Mozaik knjiga, Zagreb.					
	Relevant scientific and technical journals.					
2.13. Quality assurance methods that ensure the acquisition of exit competences	Procedures outlined in <i>Regulations and Handbook on the Quality Assurance</i> at the Univer Science: - university and faculty student survey - teaching self-evaluation: modernizing and reassessment of course's goals and content, a	and strategy of teac	hing and learning;			
	evaluation of learning outcomes by analysis of students level of success according to Stud- outgoing survey: graduate university study evaluation	dent Office data and	self-records			
2.14. Other (as the proposer wishes to add)						



1. GENERAL INFORMATION				
1.1. Course teacher	Vedran Prelogović	1.6. Year of the study programme	1 <sup>st</sup>	
1.2. Name of the course	Geography of Less Developed Countries	1.7. Credits (ECTS)	3	
1.3. Associate teachers		1.8. Type of instruction (number of hours $L + S + E + e$ -learning)	30+0+15+0 (2+0+1+0)	
1.4. Study programme (undergraduate, graduate, integrated)	Graduate University Study in GEOGRAPHY, Course: EDUCATION	1.9. Expected enrolment in the course	15	
1.5. Status of the course	Elective	1.10. Level of application of e-learning (level 1, 2, 3), percentage of online instruction (max. 20%)	1	
2. COUSE DESCRIPTION				
2.1. Course objectives	The main object of the course is to enable students to understand complex relations in the less developed countries (functional social and morphological transformations). Particular objects of the course are: synthesis of contemporary theory and methodology on transformations in the less developed countries, which are induced by the interaction of different economic, social, cultural and political factors on global, regional and local scale. On the number of examples from various less developed regions and countries of the world, problems like excessive exploitation of natural resources, population growth, over-urbanisation etc. will be discussed and explained. Special attention within this course is given to: writing of report, reading of selected texts related to the different aspects of the development of less developed countries, thematic discussions on different topics etc.			
2.2. Course enrolment requirements and entry competences required for the course	-			
2.3. Learning outcomes at the level of the programme to which the course contributes	Contemporary processes and problems in Cognitive abilities and skills: Applying knowledge in determining, definin Ability to demonstrate the knowledge and u The ability to interpret and discuss actual g	the development of the less developed countri- the development of the less developed countrie ng and solving spatial problems of medium-leve understanding of essential facts, principles and geography-related problems and processes. into education process, preparation and appro-	es. el complexity. theories in geography	



	The skills needed for evaluation, interpretation and synthesis of relevant information.
	<b>Practical abilities and skills:</b> Recognition and utilization of geographic information. Skills related to the usage of education materials and apparatus.
	Applying methodology in education-related research.
	Generic abilities and skills: Conducting literature research and use databases and other information sources.
	Information-technology skills: presentation programmes usage, word-processing and spreadsheet usage, data logging and storage, subject-related use of the Internet.
	Functioning effectively as an individual and as a team member. Autonomous continuous professional improvement needed in professional development.
	- distinguish and explain approaches in the research of the less developed countries
2.4. Learning outcomes expected at the	- explain historic geographic context of the development of the less developed countries
level of the course (4 to 10 learning	- conduct a research project on the topic (for example: demographic, urban, economic development, excessive exploitation of natural resources and the impact that it has on the environment etc). in a selected less developed country or a region of the
outcomes)	world
	- write a report/essay on a topic related to regional differences in the less developed countries
	1 INTRODUCTORY LECTURE – Goals and aims; Students obligations; Schedules of written and oral exams; Definitions of
	main notions and terms
	2 THEORETICAL FRAMEWORK – Theories and models of the less developed countries; Spatial determination of the less developed countries
	3 HISTORIC GEOGRAPHIC CONTEXT OF THE DEVELOPMENT - European expansion from 15 <sup>th</sup> to 19 <sup>th</sup> century (mercantile period); European expansion from 19 <sup>th</sup> to mid 20 <sup>th</sup> century (period of industrial colonialism); Decolonisation
2.5. Course content broken down in	4 DEMOGRAPHIC CHARACTERISTICS 1 – Number, distribution and population density
detail by weekly class schedule	5 DEMOGRAPHIC CHARACTERISTICS 2 – Migrations; Structures of the population; Population policy
(syllabus)	6 AGRICULTURE – Characteristics of agricultural production; Agriculture and environment; Expansion of agricultural land use
	7 RURAL AREAS – Models of the development of rural areas; Transformation of traditional rural structures; Socioeconomic transformations; Abandoning of rural areas
	8 URBANISATION 1 – Characteristics of urbanisation in the less developed countries; Influence of immigration; Spatial structure of the cities
	9 URBANISATION 2 – Housing problems; Squatter settlements; Emergence of megacities; Urban planning in the less developed countries



	<ul> <li>10 ECONOMIC GEOGRAPHIC CHARACTERISTICS 1 – Natural resources; Industrialisation (colonial and postcolonial period); Structure of economic sectors; Employment and unemployment</li> <li>11 ECONOMIC GEOGRAPHIC CHARACTERISTICS 2 – Tertiarisation; Unequal economic development; Influence of multinational companies; Integration into global economy; New dependence</li> <li>12. REGIONAL DEVELOPMENT (SELECTED EXAMPLES) – Regional differences and development; Regional plans, programs and models; Regional planning; Development strategies</li> <li>13. SOCIOCULTURAL CHARACTERISTICS – Changes in the way of life; Relations towards/with developed countries of the world; Importance of religion; Ethnic diversity</li> <li>14. POLITICAL CHARACTERISTICS – Colonial heritage; Political particularism; Area of conflict, Political and economic associations</li> <li>15. GLOBALISATION – Less developed countries in a globalised world; Assumption of the future development</li> </ul>						
2.6. Format of instruction:					2.7. Comments:		
2.8. Student responsibilities	Regular class attendance. Wri	ting of the I	report. Oral presentation of the	written report with	hin the thematic disc	cussions.	
2.9. Screening student work (name the	Class attendance		Research	Pr	actical training		
proportion of ECTS credits for each	Experimental work		Report		(other)		
activity so that the total number of ECTS	Essay	0,5	Seminar essay	0,5	(other)		
credits is equal to the ECTS value of the	Tests		Oral exam	1	(other)		
course )	Written exam	1	Project		(other)		
2.10. Grading and evaluating student work in class and at the final exam	Written evaluation, oral examin	nation.					
					Availability via other media		
2.11. Required literature (available in the library and via other media)	Chant, S., McIlwaine, C., 2009: <i>Geographies of Development in the 21st Century: An Introduction to the Global South</i> , Edward Elgar, Cheltenham.			5	Yes		
		Potter, R. B., Binns, T., Elliott, J. A, Smith, D., 2008: <i>Geographies of Development,</i> Pearson Education Limited, Harlow.			5	Yes	
	Williams, G., Meth, P., Willis, F	<., 2009: G	eographies of Developing Area	s: the Global	5	Yes	



	South in a Changing World, Routledge, London and New York.		
2.12. Optional literature (at the time of submission of study programme proposal)	Desai, V., Potter, R.B. (ur.), 2008: <i>The Companion to Development Studies</i> , Routledge, L Potter, R., Conway, D., Evans, R., Lloyd-Evans, S. (ur.), 2012: <i>Key Concepts in Development</i>		London.
2.13. Quality assurance methods that ensure the acquisition of exit competences	In accordance with the Rule book and Manual of quality management at the University of	Zagreb and the Fac	culty of Science.
2.14. Other (as the proposer wishes to add)			



## ELECTIVE PEDAGOGICAL, PSYHOLOGICAL AND METHODICAL COURSES

1. GENERAL INFORMATION						
1.1. Course teacher	Tajana Ljubin Golub	1.6. Year of the study programme	1 <sup>st</sup> and 2 <sup>nd</sup>			
1.2. Name of the course	Prevention of Bullying and Hazardous Behaviour	1.7. Credits (ECTS)	3			
1.3. Associate teachers	-	<ul><li>1.8. Type of instruction (number of hours L</li><li>+ S + E + e-learning)</li></ul>	15+15+0+0 (1+1+0+0)			
1.4. Study programme (undergraduate, graduate, integrated)	Graduate University Study in GEOGRAPHY, Course: EDUCATION	1.9. Expected enrolment in the course	15			
1.5. Status of the course	Elective	1.10. Level of application of e-learning (level 1, 2, 3), percentage of online instruction (max. 20%)	1			
2. COUSE DESCRIPTION						
2.1. Course objectives	Students will gain knowledge about the role prevention of risky behaviors students.	Students will gain knowledge about the role of stress and trauma of abuse in the field of education and develop skills for the prevention of risky behaviors students.				
2.2. Course enrolment requirements and entry competences required for the course	-					
2.3. Learning outcomes at the level of the programme to which the course contributes	Ability to adapt teaching practices to the in-	The ability of continuous modernization and improvement of their professional practice Ability to adapt teaching practices to the individual needs of traumatized students The ability of counseling parents about preventive measures for personality development				
2.4. Learning outcomes expected at the level of the course (4 to 10 learning outcomes)	The ability to understand the symptoms and consequences of physical, sexual, emotional abuse of children Familiarity with the basic legal requirements and sensitivity to operate in accordance with the legal standards protecting children The ability to recognize signs of peer abuse Understanding the role of stress and trauma in the development of risk behaviours Understanding and supporting the active role of schools and teachers in the prevention of risky behaviour					
2.5. Course content broken down in detail by weekly class schedule (syllabus)	<ol> <li>Introduction to the subject: the role of press.</li> <li>Role of stress and trauma, the trauma a</li> <li>Legal framework for the protection of chi</li> <li>Physical abuse and physical abuse prevs.</li> <li>Sexual abuse and sexual abuse prevent.</li> </ol>	ildren and minors vention	nality; student obligations;			



	6. Emotional abuse and negled	5						
	•	Abuse among peers and the role of teachers in prevention						
	8. Abuse between teachers an	Abuse between teachers and students						
	9. Peer mediation as a method	Peer mediation as a method of prevention						
		Prevention of Juvenile Delinquency						
	11. Prevention of antisocial be	. Prevention of antisocial behaviour						
	12. Suicide prevention							
	13. The teacher's role in the pr	revention of	risky behaviour					
	14. Collaboration with parents,	teachers, t	he police and the community in	the prevention of	of risky behaviour			
	X lectures		independent assignments	2.	7. Comments:			
	X seminars and workshops		multimedia and the interne	et				
2.6. Format of instruction:				-				
	on line in entirety		$\square$ work with mentor					
		_ partial e-learning (other)						
	field work							
2.8. Student responsibilities	Regular attendance, prelimina	-	1					
2.9. Screening student work (name the	Class attendance	0,5	Research	Pr	actical training			
proportion of ECTS credits for each	Experimental work		Report		(other)			
activity so that the total number of ECTS	Essay		Seminar essay		(other)			
credits is equal to the ECTS value of the	Tests	1,5	Oral exam		(other)			
course )	Written exam	1	Project		(other)			
2.10. Grading and evaluating student work in class and at the final exam	In the assessment affects clas	s attendand	ce, achievement and success in	a colloquium or	the written exam.			
	Title Cop					Availability via other media		
2.11. Required literature (available in the library and via other media)	1. Buljan-Flander, G., Kocijan-Hercigonja, D. (2003). <i>Zlostavljanje i zanemarivanje djece</i> . Zagreb: Marko M.				10	Yes		
	2. Ajduković, M. (2001). <i>Prevencija zlostavljanja i zanemarivanja djece</i> . Dijete i društvo, 1-2, 161-172.			10	Yes			



	1. Essau, C., Conradt, J. (2006). Agresivnost u djece i mladeži. Jastrebarsko: Naklada Slap. (selected chapters)				
2.12. Optional literature (at the time of submission of study programme	2. Ajduković, M. (2001). Utjecaj zlostavljanja i zanemarivanja u obitelji na psihosocijalni razvoj djece. Dijete i društvo, 1-2, 59- 75.				
proposal)	. Bujišić, G. (2005). Dijete i kriza. Priručnik za odgajatelje, učitelje i roditelje. Zagreb: Goldenmarketing-Tehnička knjiga.				
	4. Killen, K. (2001). Izdani: Zlostavljana djeca su odgovornost svih nas. Zagreb: DPP.				
2.13. Quality assurance methods that	Accordance with the quality management system of the University of Zagreb, quality and efficiency are monitored self-esteem				
ensure the acquisition of exit	of teachers and interviewing participants, and statistical analysis of the performance of students on the basis of data Student				
competences	office.				
2.14. Other (as the proposer wishes to					
add)					

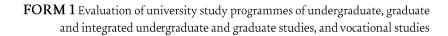


1. GENERAL INFORMATION						
1.1. Course teacher	Tajana Ljubin Golub	1.6. Year of study	1 <sup>st</sup> and 2 <sup>nd</sup>			
1.2. Name of the course	Socially Unacceptable Behaviour	1.7. Credit value (ECTS)	3			
1.3. Associate teachers		1.8. Type of instruction (number of hours L+S+E+e-learning)	15+15+0+0 (1+1+0+0)			
1.4. Study programme (undergraduate, graduate, integrated)	Graduate University Study in GEOGRAPHY, Course: EDUCATION	1.9. Expected enrolment in the course	15			
1.5. Status of the course	Elective	1.10. Level of use of e-learning (1, 2, 3 level), percentage of instruction in the course on line (20% maximum)	1			
2. COURSE DESCRIPTION	•		•			
2.1. Course objectives	prevention thereof and skills for prevention	uses and forms of antisocial behaviour, to unden.	erstand the role of teachers in the			
2.2. Enrolment requirements and required entry competences for the course	None	None				
2.3. Learning outcomes at the level of the study programme to which the course contributes	Knowledge and understanding of sociology and psychology in education. Knowledge and understanding of legislation in the field of education. The ability to transfer scientific information into education process, preparation and appropriate presentation of education materials. The skills needed for evaluation, interpretation and synthesis of relevant information. Teaching skills in various teaching forms, methods, techniques and strategies. Skills related to the usage of education materials and apparatus. Applying methodology in education-related research. Conducting literature research and use databases and other information sources. Information-technology skills: presentation programmes usage, word-processing and spreadsheet usage, data logging and storage, subject-related use of the Internet. Functioning effectively as an individual and as a team member. Autonomous continuous professional improvement needed in professional development. Skills related to the communication process in education.					
2.4. Expected learning outcomes at the level of the course (4-10 learning	Class management. Describing and differentiate various types	of antisocial behaviours				



outcomes)	Describing and explaining the	key conce	ots and theories in studying an	itisocial beha	viour					
	Differentiating between catego	orial and dir	mensional approach to antisoc	ial behaviour						
	Explaining the influence of the	biological	and environmental factors and	their interac	tion on the antisocial behaviour					
	Understand the role of a teach	ner in the pi	revention of antisocial behavio	ur and resilie	nce development					
	Understand the need for imple	ementation	the prevention activities for an	tisocial beha	viour in curriculum					
	Implementation of theoretical	plementation of theoretical knowledge in the teacher's work with students								
	1. Introduction: definition of th	e basic con	cepts (risky behaviours, antiso	ocial behavio	urs, delinquent behaviours)					
	2. The concept of normality ar	nd disorder.	Types of classifications.							
	3. Internalizing and externalizi	ing disorder	S.							
	4. Opositional defiant disorder	r and condu	ıct disorder							
	5. Agression, causes of agres	sion.								
2.5. Course content broken down in	6. Developmental psychopath	ology: psyc	hology of early and late juveni	ile delinquenc	cy.					
detail by weekly class schedule	7. Psychology of addiction bel	haviours: al	cohol and drug abuse	-	-					
(syllabus)	8. Psychology of addiction bel	haviours: vi	deo-game and internet addicti	on, gambling						
	9. Truancy, bullying									
	10. Risk and protective factors for antisocial behaviour: the role of parents and school									
	11. Risk and protective factors for antisocial behaviour: the role of personality									
	12. Risk and protective factors for antisocial behaviour: the role of peers									
	13. Programs for the prevention of antisocial behaviour									
	x lectures		independent study		2.7. Comments:					
	x seminars and workshops		multimedia and the inter	net						
2.6. Type of instruction										
	online in entirety     mixed e-learning		work with the mentor							
	i field work		(other)							
2.8. Student responsibilities	Class attendance, tests, final	written exa	n.							
2.9. Screening of student's work (specify	Class attendance	0,5	Research		Practical training					
the proportion of ECTS credits for each	Experimental work		Report							
activity so that the total number of CTS	Essay		Seminar essay	0,5	(Otherdescribe)					
credits is equal to the credit value of the	Tests	1	Oral exam		(Other—describe)					
course)	Written exam	1	Project		(Other-describe)					
2.10. Grading and evaluation of student	<b>_</b>									
work over the course of instruction and at a final exam	Final grade is formed based o	n class atte	endance, test grade and final v	vritten exam (	grade.					





	Title	Number of copies at the library	Availability via other media			
2.44. Deswired literature (evollable at the	1. Reid, J. B., Patterson, G. R., Snyder, J. (2002). <i>Antisocial behaviour in children and adolescents</i> . Washington: APA.	5	Yes			
2.11. Required literature (available at the library and via other media)	2. Bašić, J., Koller-Trbović, N., Uzelac, S. (2004). <i>Poremećaji u ponašanju i rizična ponašanja; Pristupi i pojmovna određenja</i> . Zagreb: Edukacijsko rehabilitaciji fakultet (selected chapters).	10	Yes			
	3. Lebedina Manzoni M. (2007): <i>Psihološke osnove poremećaja u ponašanju</i> , Naklada Slap, Jastrebarsko (selected chapters).	10	Yes			
2.12. Optional literature (at the time of	1. Stoff, D. M., Breiling, J., Maser, J. D. (ur). (1997). Handbook of antisocial behaviour. New York: Wiley.					
the submission of the study programme	2. Rutter, M., Giller, H., Hagell, A. (1998). Antisocial behaviour by young people. Cambridge: Cambridge University Press.					
proposal)	3. McCord, J. & Tremblay, R. (1992) (ur.). Preventing antisocial behaviour. New York: The Guilford Press.					
2.13. Quality assurance methods that ensure the acquisition of exit competences	In accordance with the quality management system of University of Zagreb, the quality an monitored by teacher's self-evaluation, student survey and statistical analysis of the stude office data.					
2.14. Other (as the proposer wishes to						
add)						



1. GENERAL INFORMATION					
1.1. Course teacher	Ružica Vuk	1.6. Year of the study programme	1 <sup>st</sup> and 2 <sup>nd</sup>		
1.2. Name of the course	Competition in Geography	1.7. Credits (ECTS)	3		
1.3. Associate teachers	-	1.8. Type of instruction (number of hours L + S + E + e-learning)	0+30+0+0 (0+2+0+0)		
1.4. Study programme (undergraduate, graduate, integrated)	Graduate University Study in GEOGRAPHY, Course: EDUCATION	1.9. Expected enrolment in the course	15		
1.5. Status of the course	Elective	1.10. Level of application of e-learning (level 1, 2, 3), percentage of online instruction (max. 20%)	1		
2. COUSE DESCRIPTION					
2.1. Course objectives	Getting to know the rules, organization, preparation and implementation of student competitions in geography at schools, municipal, cities, counties and state level. Competence development for mentoring gifted students, organization and implementation of additional and optional subjects of geography.				
2.2. Course enrolment requirements and entry competences required for the course	-				
2.3. Learning outcomes at the level of the programme to which the course contributes	Legislation in the field of education. Cognitive abilities and skills: Applying knowledge in determining, definit	gy of geography elated research. ents in the teaching of geography in elementary ing and solving spatial problems of medium-leve into education process, preparation and approp I practical training for the competition. s and grade them. ce evaluation. ation and synthesis of relevant information.	l complexity.		



	Practical abilities and skills: Modern technology assisted spatial orientation and other skills needed in fieldwork class. Skills related to the preparation, performance and evaluation of fieldwork class. Recognition and utilization of geographic information. Skills related to the usage of education materials and apparatus. Applying methodology in education-related research.
	Generic abilities and skills: Conducting literature research and use databases and other information sources. Information-technology skills: presentation programmes usage, word-processing and spreadsheet usage, data logging and storage, subject-related use of the Internet. Functioning effectively as an individual and as a team member. Autonomous continuous professional improvement needed in professional development. Skills related to the communication process in education.
2.4. Learning outcomes expected at the level of the course (4 to 10 learning outcomes)	Collect and examine information relevant to working with talent students and preparing students to compete in geography. Interpreted in specific teaching situations provisions of laws and regulations on working with gifted students. Independently create additional or elective curriculum in geography. Examine documentation of events in geography and other subjects. Prepare students for competition in geography at the school, county and state level. Independently develop written exam and practical work for the competition. Participate in the work of the school, county and state commission for competition from geography. Communication process with stakeholders in the education system and the event organizers.
2.5. Course content broken down in detail by weekly class schedule (syllabus)	<ol> <li>Objectives and structure of the course, student responsibilities, literature and evaluation student work.</li> <li>Role of competition in geography in education systems.</li> <li>The organizers of the competition in geography at school, municipal, city, county and state level.</li> <li>Evaluation of the achievements of the competition for admission in geography in secondary schools and study programme and for the advancement of teachers.</li> <li>Law on Education in Primary and Secondary Schools. Regulations on working with talent students. Ordinance on standards for teachers in primary and secondary schools. Regulations on promotion of teachers.</li> <li>General instructions for competitions and festivals.</li> <li>Special instructions for the implementation of competition in geography.</li> <li>Lessons plan and syllabus for work with talent students in regular, extra and electoral classes.</li> <li>Teaching strategies, methods, and procedures in work with talent students.</li> <li>Preparation tasks for the written exam of acquired knowledge in competitions.</li> </ol>



	11. Creating tasks for checking development of geographic skills.							
	12. Evaluation of student achie	evement and	d the scoring system.					
	1314. Analysis of student ach	nievement ir	n knowledge and skills at all lev	vels of competi	ition in geography.			
	15. Analysis of the implementa	5. Analysis of the implementation of competition at all levels.						
	X lectures		X independent assignments		2.7. Comments:			
2.6. Format of instruction:	<ul> <li>X seminars and workshops</li> <li>X exercises</li> <li>On line in entirety</li> <li>D partial e-learning</li> <li>D field work</li> </ul>		<ul> <li>multimedia and the intern</li> <li>laboratory</li> <li>work with mentor</li> <li>(other)</li> </ul>					
2.8. Student responsibilities	related to the legal basis of the classes; made preparations to	Regular attendance to courses, seminars and practical assignments. Through seminar papers dealt with the problem situation related to the legal basis of the organization and implementation of events, drafts detailed program and further remedial classes; made preparations to work with talent students, analyze the competition rules; makes test and practical work for the competition, analyze the achievements of the competition. Passing four test or written exams.						
2.9. Screening student work (name the	Class attendance	0,5	Research		Practical training		1	
proportion of ECTS credits for each	Experimental work		Report		(other)	(other)		
activity so that the total number of ECTS	Essay		Seminar essay	0,5	(other)			
credits is equal to the ECTS value of the	Tests	0,5	Oral exam		(other)	(other)		
course )	Written exam	0,5	Project		(other)			
2.10. Grading and evaluating student work in class and at the final exam	Score on the final exam is dete competition in geography; crea with talent students in regular,	ating practic	al training for competition in ge	eography; crea	ting lessons plan end s	syllabu		
						ilability via ner media		
2.11. Required literature (available in the	Nastavni plan i program geografije za osnovne i srednje škole.					ww	w.mzos.hr	
library and via other media)	Zakon o odgoju i obrazovanju u osnovnim i srednjim školama.					www.mzos.hr		
	Dokumentacija o natjecanjima					WW	w.azoo.hr	
2.12. Optional literature (at the time of submission of study programme	Cvetković-Lay, J., Sekulić-Maj	urec, A., 19	98: Darovito je, što ću s njim?	Alineja. Zagrel	D.			



proposal)	Vlahović-Štetić, V., Vizek-Vidović, V., Arambašić, L., Vojnović, N., Pavlin-Bernardić, N., 2008: Daro <i>viti učenici: Teorijski pristup i primjena u školi</i> , Institut za društvena istraživanja u Zagrebu, Zagreb.
	Pravilnik o radu s darovitim učenicima. Pravilnik o normi učitelja i nastavnika u osnovnim i srednjim školama. Pravilnik o napredovanju učitelja i nastavnika.
2.13. Quality assurance methods that ensure the acquisition of exit competences	Procedures set forth in the Regulations book and the Reference manual on quality management at the University of Zagreb, and at the Faculty of Science: - student questionnaire at the University and Faculty level - self-evaluation of courses: modernisation and revision of aims and content of the course, the strategy of teaching and learning; evaluation of learning outcome by the analysis of student success based on the Student office and our own records
2.14. Other (as the proposer wishes to	
add)	



1. GENERAL INFORMATION							
1.1. Course teacher	Vesna Bilić	1.6. Year of the study programme	1 <sup>st</sup> and 2 <sup>nd</sup>				
1.2. Name of the course	Violence against children I	1.7. Credits (ECTS)	3				
1.3. Associate teachers	-	1.8. Type of instruction (number of hours L + S + E + e-learning)	15+15+0+0 (1+1+0+0)				
1.4. Study programme (undergraduate, graduate, integrated)	Graduate University Study in GEOGRAPHY, Course: EDUCATION	1.9. Expected enrolment in the course	15				
1.5. Status of the course	Elective	1.10. Level of application of e-learning (level 1, 2, 3), percentage of online instruction (max. 20%)	1				
2. COUSE DESCRIPTION							
2.1. Course objectives	Sensitization of future teachers / teachers in issues of violence and child abuse. Understanding the fundamental impact of abuse and neglect to the healthy development of children and the consequences in later life. The increasing awareness of the importance and role of teachers / teachers in the prevention and pedagogical help neglected and abused children.						
2.2. Course enrolment requirements and entry competences required for the course	-						
2.3. Learning outcomes at the level of the programme to which the course contributes	-	of Children 2006-2012. Provided by the introduc he Government and the National Council for Hig	-				
2.4. Learning outcomes expected at the level of the course (4 to 10 learning outcomes)	The ability of early detection of problems and ignored abuse Qualification for the identification of specific forms of neglect and abuse Preparedness for helping abused children in achieving better school results Development of competencies dealing with neglected and abused children in school Readiness to collaborate with other professionals and families, and official actions (login) in cases of abuse						
2.5. Course content broken down in detail by weekly class schedule (syllabus)	<ol> <li>Definition of the problem of violence, ne</li> <li>Theoretical models to explain the cause</li> </ol>	eglect and abuse es of abuse	<ol> <li>Definition of the problem of violence, neglect and abuse</li> <li>Theoretical models to explain the causes of abuse</li> <li>Corporal punishment and child abuse (forms, signs of recognition, consequences)</li> </ol>				



2.8. Student responsibilities 2.9. Screening student work (name the proportion of ECTS credits for each activity so that the total number of ECTS credits is equal to the ECTS value of the course )	L field work Attending lectures, seminars o Class attendance Experimental work Essay Tests Written exam	r participatii 0,5		0,5 0,5 1 0,5	Practical training (other) (other) (other) (other)		
2.6. Format of instruction:	X lectures X seminars and workshops X exercises on line in entirety partial e-learning field work	X seminars and workshops       X independent assignments       2.11 commenter         X exercises       Image: multimedia and the internet       Image: multimedia and the internet         Image: on line in entirety       Image: work with mentor       Image: work with mentor         Image: online in entirety       Image: work with mentor       Image: work with mentor					
	<ul> <li>4. Emotional abuse (defining concepts, forms, signs of recognition, consequences)</li> <li>5. Sexual Assault</li> <li>6. Child neglect</li> <li>7. Neglect and abuse of children in the family (family dynamics, parental characteristics, risk and protective factors, witnessing family violence)</li> <li>8. Exposure of children to domestic violence</li> <li>9. Who are the abusers?</li> <li>10. Introduce students to recognize signs of some form of abuse in the classroom - based examples and a video presentation and discussion of common</li> <li>11. Traumatic experience of abuse and its consequences (emotional, cognitive, social, behavioral)</li> <li>12. Simulation pedagogical sequence from the classroom in order to identify learning difficulties and behavior of abused children</li> <li>13. Overall approach to teacher / teacher abused children (indicators, talk, treatment, help)</li> <li>14. Development notion of protecting children from abuse and current legislation</li> </ul>						



	Bilić, V., Buljan Flander, G., Hrpka, H., 2012: Nasilje nad djecom i među djecom. Jastrebarsko: Naklada Slap	10	Yes			
	Buljan Flander, G., Kocijan Hercigonja, D., 2003: <i>Zlostavljanje i zanemarivanje djece</i> . Zagreb: Marko M.	10	Yes			
	Bonnet, C., 2000: <i>Razbijeno dijete - incest i pedofilija</i> . Zagreb: Nova promocija Zagreba.					
	Hirigoyen, M., 2003: Moralno zlostavljanje: perverzno nasilje u svakodnevici. Zagreb: AGM.					
2.12. Optional literature (at the time of	Killen, K., 2001: Izdani: Zlostavljana djeca su odgovornost svih nas. Zagreb: DPP.					
submission of study programme	May-Cahahal, C., Herczog, M., 2004: Seksualno zlostavljanje djece u Europi. Zagreb: Ibis grafika.					
proposal)	Pećnik, N., 2003: <i>Međugeneracijski prijenos zlostavljanja djece</i> . Jastrebarsko: Naklada Slap.					
	Sanderson, C., 2005: Zavođenje djeteta. Zagreb: VBZ.					
2.13. Quality assurance methods that	Accordance with the quality management system of the University of Zagreb, quality and	efficiency are monit	ored self-esteem			
ensure the acquisition of exit	of teachers and interviewing participants, and statistical analysis of the performance of students on the basis of data Student					
competences	office.					
2.14. Other (as the proposer wishes to						
add)						



1. GENERAL INFORMATION				
1.1. Course teacher	Dubravka Miljković	1.6. Year of the study programme	2 <sup>nd</sup>	
1.2. Name of the course	Class-room Management	1.7. Credits (ECTS)	4	
1.3. Associate teachers	Tomislava Vidić	1.8. Type of instruction (number of hours L + S + E + e-learning)	30+30+0+0 (2+2+0+0)	
1.4. Study programme (undergraduate, graduate, integrated)	Graduate University Study in GEOGRAPHY, Course: EDUCATION	1.9. Expected enrolment in the course	15	
1.5. Status of the course	Elective	1.10. Level of application of e-learning (level 1, 2, 3), percentage of online instruction (max. 20%)	1	
2. COUSE DESCRIPTION				
2.1. Course objectives	Learning how to create a stimulating class	sroom climate for learning.		
2.2. Course enrolment requirements and entry competences required for the course	-			
2.3. Learning outcomes at the level of the programme to which the course contributes	<ul> <li>The subject contributes to raising the level of satisfaction with teacher chosen profession and enhancing the quality of school (organizational) climate, the development of generic competencies and skills:</li> <li>The literature search and sources.</li> <li>Information-technology skills: the use of presentation software, use software for word processing and spreadsheet calculation, collection and storage of data, the use of the Internet.</li> <li>Efficient work independently and in a team.</li> <li>Individual work needed for professional advancement and professional development.</li> <li>Effective communication with all stakeholders in the education system.</li> <li>Classroom management.</li> </ul>			
2.4. Learning outcomes expected at the level of the course (4 to 10 learning outcomes)	After the meeting of commitments, students will be able to:         - Identify factors that contribute to motivation, learning and prosocial behavior of students         - Implement strategies to prevent discipline problems         - Connect theory and practice in the analysis of behavioral problems in students         - Understand the connection between effective teaching and good classroom management         - Create an environment conducive to learning         - Analyze their own teaching practices and to identify areas in need of change - to improve classroom management skills			



	- Understand the profit of the g	good coope	ration with parents				
	General principles of classroom management (1 +1)						
	Approaches (styles) and models for classroom management. (2 +2)						
	Strategies to create an effective	ve school er	nvironment for learning. (3 +3)	)			
2.5. Course content broken down in	Rules and Procedures (1 +1)						
detail by weekly class schedule	What affects the discipline and	at affects the discipline and classroom management (2 +2)					
(syllabus)	Responding to disruptive beha	avior (2 +2)					
	Restitution. (1 +1)						
	Teaching based on student ch	aracteristic	s and abilities. (3 +3)				
	Improving cooperation betwee	n parents a	and schools. (1 +1)				
	X lectures		X independent assignment	s 2	2.7. Comments:		
	X seminars and workshops		multimedia and the inter				
2.6. Format of instruction:							
	on line in entirety		work with mentor				
	partial e-learning		(other)				
	field work	<u> </u>					
2.8. Student responsibilities	Regular attendance of lectures presentation of a seminar paper			in workshops and	i seminars, preparatio	on and	
2.9. Screening student work (name the	Class attendance	0,5	Research	1 F	Practical training		
proportion of ECTS credits for each	Experimental work		Report		(other)		
activity so that the total number of ECTS	Essay		Seminar essay	1	(other)		
credits is equal to the ECTS value of the	Tests		Oral exam		(other)		
course )	Written exam	1,5	Project		(other)		
2.10. Grading and evaluating student	Evaluates the regularity and a	ctive partici	pation in lectures and worksho	ops, quality indep	endent research and	seminar papers,	
work in class and at the final exam	the quality of the presentation	of research	results in writing and orally a	nd achievements	on a written exam.		
					Number of	Availability via	
			Title		copies in the	other media	
2.11. Required literature (available in the					library		
library and via other media)	Rijavec, M., Miljković, D., 2010			IEP-D2.	10	Yes	
	Bošnjak, B., 1997: Drugo lice	-			10	Yes	
	Cowley, S., 2003: Getting the				5	Yes	
	Marzano, R. J., Marzano, J. S.	., Pickering	, D. J., 2003: <i>Classroo<mark>m Mana</mark></i>	agement That	5	Yes	



	Works: Research-Based Strategies for Every Teacher. Association for Supervision & Curriculum Deve http://assafii.com/v1/web_documents/classroom_mgmtthat_works.pdf	10	No.		
	Miljković, D., Rijavec, M., 2006: <i>Kako biti bolji.</i> Zagreb: IEP-D2. Vizek-Vidović, V., Rijavec, M., Vlahović-Štetić, V., Miljković, D., 2014: <i>Psihologija</i> <i>obrazovanja</i> . Zagreb: IEP-Vern, chapter V.	10 10	Yes Yes		
	Emmer E. T., Evertson, C. M., 2013: Classroom Management for Middle and High School Saddle River, NJ: Pearson.	l I Teachers (9th Edit	ion). Upper		
2.12. Optional literature (at the time of submission of study programme	Evertson, C. M., Emmer E. T., 2013: Classroom Management for Elementary Teachers (9th Edition) Upper Saddle River, NJ: Pearson.				
proposal)	Nelsen, J., Lott, L., Glenn, S., 2011: Positive discipline in the classroom. New York: Three Rivers Press.				
	Roffey, S., 2004: The new teacher's survival guide to behaviour. London: Paul Chapman Publishing.				
2.13. Quality assurance methods that ensure the acquisition of exit competences	Self-assessments and teacher survey participants and statistical analysis of the performation Student office.	nce of students on t	ne basis of data		
2.14. Other (as the proposer wishes to add)					



1. GENERAL INFORMATION						
1.1. Course teacher	Tajana Ljubin Golub	1.6. Year of the study programme	2 <sup>nd</sup>			
1.2. Name of the course	Prevention of Bullying and Hazardous Behaviour	1.7. Credits (ECTS)	4			
1.3. Associate teachers	-	1.8. Type of instruction (number of hours L + S + E + e-learning)	15+15+0+0 (1+1+0+0)			
1.4. Study programme (undergraduate, graduate, integrated)	Graduate University Study in GEOGRAPHY, Course: EDUCATION	1.9. Expected enrolment in the course	15			
1.5. Status of the course	Elective	1.10. Level of application of e-learning (level 1, 2, 3), percentage of online instruction (max. 20%)	1			
2. COUSE DESCRIPTION	-					
2.1. Course objectives	Students will gain knowledge about the role prevention of risky behaviors students.	e of stress and trauma of abuse in the field of e	ducation and develop skills for the			
2.2. Course enrolment requirements and entry competences required for the course	-					
2.3. Learning outcomes at the level of the programme to which the course contributes	Ability to adapt teaching practices to the inc The ability of counseling parents about pre	The ability of continuous modernization and improvement of their professional practice Ability to adapt teaching practices to the individual needs of traumatized students The ability of counseling parents about preventive measures for personality development				
2.4. Learning outcomes expected at the level of the course (4 to 10 learning outcomes)	The ability to understand the symptoms and consequences of physical, sexual, emotional abuse of children Familiarity with the basic legal requirements and sensitivity to operate in accordance with the legal standards protecting children The ability to recognize signs of peer abuse Understanding the role of stress and trauma in the development of risk behaviours Understanding and supporting the active role of schools and teachers in the prevention of risky behaviour					
2.5. Course content broken down in detail by weekly class schedule (syllabus)	<ol> <li>Understanding and supporting the active role of schools and teachers in the prevention of risky behaviour</li> <li>Introduction: the role of prevention in the development of a healthy personality</li> <li>The role of stressors and trauma, trauma types and consequences; the relation between stress and trauma with developmental psychopathology</li> <li>Child and juvenile protection – legal framework</li> <li>Physical abuse and prevention</li> <li>Sexual abuse and prevention</li> </ol>					



	<ol> <li>Emotional abuse and neglect</li> <li>Bullying and the role of teacher in prevention of bullying</li> <li>Teacher-student abuse</li> <li>Peer mediation as method of prevention</li> <li>Consequences – developmental psycholopathology</li> <li>Prevention of antisocial behavior</li> <li>Suicide prevention</li> </ol>						
	<ol> <li>Teacher's role in preventio</li> <li>Working with parents, polic</li> </ol>		munity towards the prevention	of students' ris	ky behaviors		
2.6. Format of instruction:	X lectures       independent assignments       2.7.         X seminars and workshops       multimedia and the internet       laboratory         Image: online in entirety       work with mentor       (other)         Image: field work       field work       0				2.7. Comments:		
2.8. Student responsibilities	Regular attendance, prelimina	ry exam.					
2.9. Screening student work (name the proportion of ECTS credits for each activity so that the total number of ECTS	Class attendance Experimental work Essay	0,5	Research Report Seminar essay	1	Practical training (other) (other)		
credits is equal to the ECTS value of the course )	Tests Written exam	1,5 1	Oral exam Project		(other) (other)		
2.10. Grading and evaluating student work in class and at the final exam	In the assessment affects clas	s attendand	ce, achievement and success in	n a colloquium	on the written exam.	·	
			Title		Number of copies in the library	Availability via other media	
2.11. Required literature (available in the	1. Buljan-Flander, G., Kocijan-Hercigonja, D. (2003). <i>Zlostavljanje i zanemarivanje di</i> ece. Zagreb: Marko M				10	Yes	
library and via other media)	<i>djece</i> . Zagreb: Marko M. 2. Ajduković, M. (2001). <i>Prevencija zlostavljanja i zanemarivanja djece</i> . Dijete i društvo, 1-2, 161-172.				, 10	Yes	



	1. Essau, C., Conradt, J. (2006). Agresivnost u djece i mladeži. Jastrebarsko: Naklada Slap. (selected chapters)
2.12. Optional literature (at the time of submission of study programme	2. Ajduković, M. (2001). Utjecaj zlostavljanja i zanemarivanja u obitelji na psihosocijalni razvoj djece. Dijete i društvo, 1-2, 59- 75.
proposal)	3. Bujišić, G. (2005). Dijete i kriza. Priručnik za odgajatelje, učitelje i roditelje. Zagreb: Goldenmarketing-Tehnička knjiga.
	4. Killen, K. (2001). Izdani: Zlostavljana djeca su odgovornost svih nas. Zagreb: DPP.
2.13. Quality assurance methods that	Accordance with the quality management system of the University of Zagreb, quality and efficiency are monitored self-esteem
ensure the acquisition of exit	of teachers and interviewing participants, and statistical analysis of the performance of students on the basis of data Student
competences	office.
2.14. Other (as the proposer wishes to	
add)	



1. GENERAL INFORMATION					
1.1. Course teacher	Vesna Bilić	1.6. Year of the study programme	2 <sup>nd</sup>		
1.2. Name of the course	Violence against Children II	1.7. Credits (ECTS)	3		
1.3. Associate teachers	-	1.8. Type of instruction (number of hours L $30+15+0+0$ + S + E + e-learning) $(2+1+0+0)$			
1.4. Study programme (undergraduate, graduate, integrated)	Graduate University Study in GEOGRAPHY, Course: EDUCATION	1.9. Expected enrolment in the course	15		
1.5. Status of the course	Elective	1.10. Level of application of e-learning (level 1, 2, 3), percentage of online instruction (max. 20%)	1		
2. COUSE DESCRIPTION					
2.1. Course objectives	Sensitization of future teachers / teachers in issues of violence and child abuse. Understanding the fundamental impact of abuse and neglect to the healthy development of children and the consequences in later life. The increasing awareness of the importance and role of teachers / teachers in the prevention and pedagogical help neglected and abused children.				
2.2. Course enrolment requirements and entry competences required for the course	-				
2.3. Learning outcomes at the level of the programme to which the course contributes		of Children 2006-2012. Provided by the introduc he Government and the National Council for Hig	-		
2.4. Learning outcomes expected at the level of the course (4 to 10 learning outcomes)	The ability of early detection of problems and ignored abuse Qualification for the identification of specific forms of neglect and abuse Preparedness for helping abused children in achieving better school results Development of competencies dealing with neglected and abused children in school Readiness to collaborate with other professionals and families, and official actions (login) in cases of abuse				
2.5. Course content broken down in detail by weekly class schedule (syllabus)	<ol> <li>Child abuse in the school context</li> <li>Abuse among peers (classically - physically)</li> <li>The impact of abuse on school outcome</li> </ol>	cal and verbal, relational, electronic)			



	<ul> <li>4. Why abused children difficult</li> <li>5. Overall approach to teacher</li> <li>6. Help abused children in the SPECIAL FORMS OF ABUSE</li> <li>7. Fetal forms of abuse (fetal etal forms of abuse (fetal etal forms of abuse (fetal etal forms). Media Violence</li> <li>10. Detecting and reporting children in cases of 11. Ethical dilemmas in work at 12. Cooperation teachers / teat 13. Protect children in cases of 1415. Project: An integrated at 13.</li> </ul>	/ teacher a classroom : xposure to irough inter ild abuse nd research chers with o f specific fo	bused children (indicators, disc alcohol and drugs) mediaries n with abused children other professionals (multidiscipl rms of abuse and current legisl	linary approach ation inst and among	) g children	
2.6. Format of instruction:	X seminars and workshops		work with mentor		2.7. Comments:	
2.8. Student responsibilities	Attending lectures, seminars o	r participati	ng in the project, exam.			
2.9. Screening student work (name the	Class attendance	0,5	Research	0,5 F	Practical training	
proportion of ECTS credits for each	Experimental work		Report		(other)	
activity so that the total number of ECTS	Essay		Seminar essay	0,5	(other)	
credits is equal to the ECTS value of the	Tests		Oral exam	1	(other)	
course )	Written exam		Project	0,5	(other)	
2.10. Grading and evaluating student work in class and at the final exam	Knowledge is checked continu project. The exam can be put i	•		ercises, semina	rs and workshops, w	orking on a group
2.11. Required literature (available in the	Title			Number of copies in the library	Availability via other media	
library and via other media)	Bilić, V., Buljan Flander, G., Hr Jastrebarsko: Naklada Slap.	pka, H., 20	12: Nasilje nad djecom i među	djecom.	10	Yes
	Essau, C., Conradt, J., 2006: A	Agresivnost	u djece i mladeži. Jastrebarsko	o: Naklada	10	Yes



	Slap.		
	Olveus, D., 1998: Nasilje među djecom u školi. Zagreb: Školska knjiga.	10	
	Buljan Flander, G. (ur.), 2006: <i>Nasilje preko Interneta</i> . Zagreb: Poliklinika za zaštitu djece Grada Zagreba.	10	
	Buljan Flander, G., 2010: <i>Izloženost djece nasilju-jesmo li nešto naučili</i> ? Zbornik radova Psihologija nasilja i zlostavljanja.	10	
	Bilić, V., Karlović, A. (ur.), 2004: <i>Nasilje među djecom</i> . Zagreb: Poliklinika za zaštitu djece	Grada Zagroba i M	inistarstvo
2.12. Optional literature (at the time of submission of study programme proposal)	prosvjete.		
	Nasilje u školama - izazov lokalnoj zajednici, Zagreb: IBIS.		
	Ajduković, M., Rajtar, M., Sušec, N., 2010: Specifičnosti etike istraživanja nasilja nad djecom. Zbornik III znanstveno stručnog skupa posvećenog pitanjima nasilja. Osijek: Filozofski fakultet.		
	Bilić, V., Zloković, J., 2004: Fenomen maltretiranja djece: oblici pomoći obitelji i školi. Zagreb: Naklada Ljevak.		
2.13. Quality assurance methods that ensure the acquisition of exit competences	Accordance with the quality management system of the University of Zagreb, quality and efficiency are monitored self-esteem of teachers and interviewing participants, and statistical analysis of the performance of students on the basis of data Student office.		
2.14. Other (as the proposer wishes to add)			